## ARTICLE 1

## TITLE, INTERPRETATION AND ENACTMENT

#### SECTION 100

#### TITLE:

This resolution shall be known and may be cited to as the "Zoning Resolution of the Township of Sheffield".

## SECTION 110

## PROVISIONS OF RESOLUTION DECLARED TO BE MINIMUM REQUIREMENTS:

In their interpretation and application, the provisions of this resolution shall be held to be minimum requirements, adopted for the promotion of the public health, safety, and the general welfare. Whenever the requirements of this resolution conflict with the requirements of any other lawfully adopted rules, regulations, or resolutions, the most restrictive, or that imposing the higher standards shall govern.

## SECTION 120

#### SEPARABILITY CLAUSE:

Should any section or provision of this resolution be declared by the courts to be unconstitutional or invalid, such decision shall not affect the validity of the resolution as a whole, or any part thereof other than the part of declared to be unconstitutional or invalid.

## SECTION 130

## REPEAL OF CONFLICTING RESOLUTION, EFFECTIVE DATE:

All resolutions or parts of resolutions in conflict with this zoning resolution or inconsistent with the provisions of this resolution are hereby repealed to the extent necessary to give this resolution full force and effect. This resolution shall become effective from and after the date of its approval and adoption, as provided by law.

## ARTICLE 2

## DEFINITIONS

## INTERPRETATION OF TERMS OR WORDS:

For the purpose of this resolution, certain terms or words used herein shall be interpreted as follows:

1. The word "person" includes a firm, association, organization, partnership, trust, company, or corporation as well as an individual.

2. The present tense includes the future tense, the singular number includes the plural, and the plural number includes the singular.

3. The word "shall" is a mandatory requirement, and word "may" is a permissive requirement, and the word "should" is a preferred requirement.

4. The words "used" or "occupied" include the words "intended, designed, or arranged to be used or occupied".

5. The word "lot" includes the words "plot" or "parcel".

#### ACCESSORY USE OR STRUCTURE:

A use or structure on the same lot with, and of a nature customarily incidental and subordinate to, the principal use or structure.

#### AGRICULTURE:

The use of land for farming, dairying, pasturage, agriculture, horticulture, floriculture, viticulture, and animal and poultry husbandry and the necessary accessory uses for packing, treating, or storing the produce, provided, however that:

1. The operation of any such accessory uses shall be secondary to that of normal agricultural activities; and

2. The above uses shall not include the feeding or sheltering of animals or poultry in penned enclosures within 100 feet of any residential zoning district. Agriculture does not include the feeding of garbage to animals or the operation or maintenance of a commercial stockyard or feedyard.

#### AIRPORT:

Any runway, land area or other facility designed or used either publicly or privately by any person for the landing and taking-off of aircraft, including all necessary taxiways, aircraft storage and tie-down areas, hangars and other necessary buildings, and open spaces.

#### ALLEY: See Thoroughfare

#### ALTERATIONS, STRUCTURAL:

Any change in the supporting members of a building such as bearing walls, columns, beams, or girders.

#### AUTOMOTIVE REPAIR:

The repair, rebuilding or reconditioning of motor vehicles or parts thereof, including collision service, painting, and steam cleaning of vehicles.

AUTOMOTIVE, MANUFACTURED HOME, RECREATIONAL VEHICLES, AND FARM IMPLEMENT SALES: The sale or rental of new and used motor vehicles, manufactured homes, recreational vehicles, or farm implements, but not including repair work except incidental warranty repair of the same, to be displayed and sold on the premises.

## AUTOMOTIVE WRECKING:

The dismantling or wrecking of used motor vehicles, manufactured homes, recreational vehicles, or the storage, sale or dumping of dismantled, partially dismantled, obsolete or wrecked vehicles or their parts.

AUTOMOBILE, DISABLED: See Disabled Vehicles

#### AUTOMOBILE GRAVEYARD:

Means any establishment or place of business which is maintained, used or operated for storing, keeping, buying, or selling wrecked, scrapped, ruined, or dismantled motor vehicles or motor vehicle parts.

## BASEMENT:

tru.

A story all or partly underground but having at least one-half of its height below the average level of the adjoining ground.

#### **BUILDING:**

Any structure designed or intended for the support, enclosure, shelter, or protection of persons, animals, chattels, or property.

#### BUILDING, ACCESSORY:

A building detached from, but located on the same lot as the principal building, the use of which is incidental and accessory to that of the main building or use.

Ŧ

BUILDING, HEIGHT:

The vertical distance measured from the average elevation of the proposed finished grade at the front of the building to the highest points of the roof for flat roofs, to the deck line of mansard roofs, and the mean height between eaves and ridge for gable, hip and gambrel roofs.

BUILDING LINE: See Setback Line

#### BUILDING, PRINCIPAL:

A building in which is conducted the main or principal use of the lot on which said building is situated.

#### BUSINESS, GENERAL:

Commercial uses which generally require locations on or near major thoroughfares and/or their intersections, and which tend, in addition to serving day to day needs of the community, also supply the more durable and permanent needs of the whole community. General business uses include, but need not be limited to, such activities as supermarkets; stores that sell hardware, apparel, footwear, appliances, and furniture; department stores; and discount stores.

## CELLAR:

That portion of the building wholly below, or with less than half of its ceiling height above the average finished grade of the ground adjoining the building.

## **CEMETERY:**

Land used or intended to be used for the burial of the human or animal dead and dedicated for cemetery purposes, including crematories, mausoleums, and mortuaries if operated in connection with and within the boundaries of such cemetery.

## CHANNEL:

A natural or artificial watercourse of perceptible extent, with bed and banks to confine and conduct continuously or periodically flowing water.

#### CLINIC:

A place used for the care, diagnosis and treatment of sick, ailing, infirm, or injured persons, and those who are in need or medical and surgical attention, but who are not provided with board or room or kept overnight on the premises.

## CLUB:

A building or portion thereof or premises owned or operated by a person for social, literary, political, educational, or recreational purpose primarily for the exclusive use of members and their guests.

## COMMERCIAL ENTERTAINMENT FACILITIES:

Any profit making activity which is generally related to the entertainment field, such as motion picture theaters, carnivals, nightclubs, cocktail lounges, and similar entertainment activities.

#### COMPREHENSIVE DEVELOPMENT PLAN:

A plan, or any portion thereof, adopted by the County Planning Commission showing the general location and extent of present and proposed physical facilities including housing, industrial and commercial uses, major thoroughfare, parks, schools, and other community facilities. This plan establishes the goals, objectives, and policies of the Township.

## CONDITIONAL USE:

A non-transferable use permitted within a district other than a principally permitted use, requiring a conditional use permit and aproval of the Board of Zoning Appeals. Conditional uses permitted in each district are listed in the Official Schedule of Conditional Uses (See Article 5).

## CONDITIONAL USE PERMIT:

A permit issued by the Zoning Inspector upon approval by the Board of Zoning Appeals to allow a use other than a principally permitted use to be established within the district.

CORNER LOT: See Lot Types

CUL-DE-SAC: See Thoroughfare

DEAD-END STREET: See Thoroughfare

## 

DENSITY: A unit of measurement; the number of dwelling units per acre of land.

1. Gross Density - the number of dwelling units per acre of the total land to be developed.

2. Net Density - the number of dwelling units per acre of land when the acreage involved includes only the land devoted to residential uses.

#### DISABLED VEHICLE:

Any type of motor vehicle that meets any one of the following criteria:

1. The vehicle does not have a current license

2. The vehicle is apparently mechanically inoperatable

3. The vehicle is extensively damaged (i.e. missing wheels, motor, tires or transmission)

4. The vehicle is in a dilapidated or broken down state.

## DWELLING:

Any building or structure (except a recreational vehicle or manufactured home as defined by Ohio Revised Code 4501.01) which is wholly or partly used or intended to be used for living or sleeping by one or more human occupants.

## DWELLING UNIT:

Space, within a dwelling, comprising living, dining, sleeping room or rooms, storage closets, as well as space and equipment for cooking, bathing, and toilet facilities, all used by only one family and its household employees.

#### DWELLING, SINGLE FAMILY:

A dwelling consisting of a single dwelling unit only, separated from other dwelling units by open space.

#### DWELLING, TWO-FAMILY:

A dwelling consisting of two dwelling units which may be either attached side by side or one above the other, and each unit having a separate or combined entrance or entrances.

### DWELLING, MULTI-FAMILY:

rooms.

A dwelling consisting of three or more dwelling units including condominiums with varying arrangements of entrances and party walls. Multi-family housing may include public housing and industrialized units.

#### DWELLING, INDUSTRIALIZED UNIT:

An assembly of materials or products comprising all or part of a total structure which, when constructed, and when installed, constitutes a dwelling unit, except for necessary preparations for its placement, and including a modular or sectional unit but not a manufactured home as defined by Ohio Revised Code 4501.01.

DWELLING, ROOMING HOUSE (BOARDING HOUSE, LODGING HOUSE, DORMITORY): A dwelling or part thereof, other than a hotel, motel or restaurant where meals and/or lodging are provided for compensation, for three or more unrelated persons where no cooking or dining facilities are provided in the individual

#### RASEMENT:

Authorization by a property owner for the use by another, and for a specified purpose, of any designated part of his property.

#### ESSENTIAL SERVICES:

The erection, construction, alteration, or maintenance, by public utilities or other government agencies, of underground gas, electrical, steam or water transmission, or distribution systems, collection, communication, supply or disposal systems or sites, including poles, wires, mains, drains, sewers, pipes, traffic signals, hydrants, or other similar equipment and accessories in connection therewith which are reasonably necessary for the furnishing of adequate services by such public utilities or other governmental agencies or for the public health or safety or general welfare, but not including buildings.

#### FAMILY:

One or more persons occupying a single dwelling unit, provided that unless all members are related by blood, adoption, or marriage, no such dwelling shall contain over four persons but any number of foster children will be permitted.

## FENCE:

A barrier at least six feet in height, constructed of non-transparent material, and maintained so as to obscure the junk from the ordinary view of persons passing upon township roads covered by Sections 4737.05 to 4737.99 inclusive of the Ohio Revised Code.

#### FLOODWAY:

That portion of the flood plain, including the channel, which is reasonably required to convey the regional flood waters. Floods of less frequent recurrence are usually contained completely within the floodway.

#### FLOOR AREA OF A RESIDENTIAL BUILDING:

The sum of the gross horizontal area of the several floors of a residential building, excluding basement floor areas not devoted to residential use, but including the area of roofed porches and roofed terraces. All dimensions shall be measured between interior faces of walls.

## FLOOR AREA OF A NON-RESIDENTIAL BUILDING (TO BE USED IN CALCULATING PARKING REQUIREMENTS):

The floor area of the specified use excluding stairs, wash-rooms, elevator shafts, maintenance shafts and rooms, storage spaces, display windows, and fitting rooms, and similar areas.

#### FLOOR AREA, USABLE:

Measurement of usable floor area shall be the sum of the horizontal areas of

7

the several floors of the building, measured from the interior faces of the exterior walls.

#### FOOD PROCESSING:

The preparation, storage, or processing of food products. Examples of these activities include bakeries, dairies, canneries, and other similar businesses.

## GARAGES, PRIVATE:

A detached or attached accessory building or portion of a principal building for the parking or temporary storage of automobiles, recreational vehicles, and/or boats of the occupants of the premises and wherein:

 Not more than one space is rented for parking to person not resident on the premises;

No more than one commercial vehicle per dwelling unit is parked or stored;

3. The commercial vehicle permitted does not exceed two tons capacity.

#### GARAGE, PUBLIC:

A principal or accessory building other than a private garage, used for parking or temporary storage of passenger automobiles, and in which no service shall be provided or remuneration.

#### GARAGE, SERVICE STATION:

Buildings and premises where gasoline, oil, grease, batteries, tires, and motor vehicle accessories may be supplied and dispensed at retail, and where in addition, the following services may be rendered and sales made:

- 1. Sales and service of spark plugs, batteries, and distributors parts;
- 2. Tire servicing and repair, but not recapping or regrooving;

3. Replacement of mufflers and tail pipes, water hose, fan belts, brake fluid, light bulbs, fuses, floor mats, seat covers, windshield wipers and blades, grease retainers, wheel bearings, mirrors, and the like;

Radiator cleaning and flushing;

- 5. Washing, polishing, and sale of washing and polishing materials;
- 6. Greasing and lubrication;
- 7. Providing and repairing fuel pumps, oil pumps, and lines;
- 8. Minor servicing and repair of carburetors;

#### Adjusting and repairing brakes;

10. Minor motor adjustment not involving removal of the head or crankcase or racing the motor;

11. Sales of cold drinks, packaged food, tobacco, and similar convenience goods for service station customers, as accessory and incidental to principal operations;

12. Provisions of road maps and other informational material to customers, provision of restroom facilities;

13. Warranty maintenance and safety inspections.

Uses permissible at a service station do not include major mechanical and body work, straightening of body parts, painting, welding, storage of automobiles not in operation condition, or other work involving noise, glare, fumes, smoke, or other characteristics to an extent greater than normally found in filling stations. A filling station is not a repair garage nor a body shop.

#### HOME OCCUPATION:

An occupation conducted in a single-family dwelling unit, provided that:

1. No more than one person other than members of the family residing on the premises shall be engaged in such occupation;

2. The use of the dwelling unit for the home occupation shall be clearly incidental and subordinate to its use for residential purposes by its occupants, and not more than twenty-five (25) percent of floor area of the dwelling unit shall be used in the conduct of the home occupation;

3. There shall be no change in the outside appearance of the building or premises, or other visible evidence of the conduct of such home occupation other than one sign, not exceeding four square feet in area, non-illuminated, and mounted flat against the wall of the principal building;

4. No traffic shall be generated by such home occupation in greater volume than would normally be expected in a residential neighborhood, and any need for parking generated by the conduct of such home occupation shall meet the off-street parking requirements as specified in this resolution and shall not be located in a required front yard;

5. No equipment or process shall be used in such home occupation which creates noise, vibration, glare, fumes, odors, or electrical interference detectable to the normal senses off the lot. In the case of electrical interference, no equipment or process shall be used which creates visual or audible interference in any radio or television receivers off the premises or cause fluctuations in line voltage off the premises.

## HOTEL OR MOTEL AND APARTMENT HOTEL:

A building in which lodging or boarding and lodging are provided and offered to the public for compensation. As such it is open to the public in contradistinction to a boarding house, rooming house, lodging house, or dormitory which is herein separately defined.

## JUNK:

Old or scrap copper, brass, rope, rags, trash, waste, batteries, paper, rubber, junked, dismantled or wrecked automobiles or parts thereof, iron, steel, and other old or scrap ferrous or non-ferrous materials.

## JUNK BUILDINGS, JUNK SHOPS, JUNK YARDS:

Any land, property, structure, building, or combination of the same, on which junk is stored or processed.

## KENNEL:

Any lot or premises on which three (3) or more dogs more than four (4) months of age are housed, groomed, bred, boarded, trained, or sold.

## LOADING SPACE, OFF-STREET:

Space logically and conveniently located for bulk pickups and deliveries, scaled to delivery vehicles expected to be used, and accessible to such vehicles when required off-street parking spaces are filled. Required off-street loading space is not to be included as off-street parking space in computation of required off-street parking spaces. All off-street loading spaces shall be located totally outside of any street or alley right-of-way.

LOCATION MAP: See Vicinity Map

#### LOTI

For the purposes of this resolution, a lot is a parcel of land of sufficient size to meet minimum zoning requirements for use, coverage, and area, and to provide such yards and other open spaces as are herein required. Such lot shall have frontage on an improved public street, or on an approved private street, and may consist of:

1. A single lot of record;

2. A portion of a lot of record;

3. A combination of complete lots of record, of complete lots of record and portions of lots of record, or of portions of lots of record.

Martin St. And Martin

#### LOT COVERAGE:

The ratio of enclosed ground floor area of all buildings on a lot to the horizontally projected area of the lot, expressed as a percentage.

and the second second in the second s

#### LOT FRONTAGE:

The front of a lot shall be construed to be the portion nearest the street. For the purpose of determining yard requirements on corner lots and through lots, all sides of a lot adjacent to streets shall be considered frontage, and yards shall be provided as indicated under "Yards" in this Section.

#### LOT MEASUREMENTS:

A lot shall be measured as follows:

The State of a an a manth, a chair 1. Depth: The distance between the mid-points of straight lines connecting the foremost points of the side lot lines in front and the rearmost points of the side lot lines in the rear.

2. Width: The distance betweeen straight lines connecting front and rear lot lines at each side of the lot, measured at the building setback line. 

#### LOT OF RECORD:

A lot which is part of a subdivision recorded in the office of the County Recorder, or a lot or parcel described by metes and bounds, the description of which has been so recorded.

一日月 日本田子 一次代表

## LOT TYPES:

福

128

LOT TYPES: Terminology used in this resolution with reference to corner lots, interior 5 \* : t . t lots and through lots is as follows:

1. Corner Lot: A lot located at the intersection of two or more streets. A lot abutting on a curved street or streets shall be considered a corner lot if straight lines drawn from the foremost points of the side lot lines to the foremost point of the lot meet at an interior angle of less than one hundred thirty-five (135) degrees.

a contract we have a state of the second 2. Interior Lot: A lot with only one frontage on a street.

In the a work to be the the the 3. Through Lot: A lot other than a corner lot with frontage on more than one street. Through lots abutting two streets may be referred to as double frontage lots.

4. Reversed Frontage Lot: A lot on which frontage is at right angles to the general pattern in the area. A reversed frontage lot may also be a corner lot.

NOTE: See Figures 1 & 2 at the end of Article 2.

## MAJOR THOROUGHFARE PLAN:

The portion of the comprehensive plan adopted by the County Planning Commission

indicating the general location recommended for arterial, collector, and local thoroughfares within the appropriate jurisdiction.

## MAINTENANCE AND STORAGE FACILITIES:

Land, buildings, and structures devoted primarily to the maintenance and storage of construction equipment and material.

## MANUFACTURING, HEAVY:

Manufacturing, processing, assembling, storing, testing, and similar industrial uses which are generally major operations and extensive in character; require large sites, open storage and service areas; extensive service and facilities, ready access to regional transportation; and normally generate some nuisances such as smoke, noise, vibration, dust, glare, air pollution, and water pollution, but not beyond the district boundary.

#### MANUFACTURING, LIGHT:

Manufacturing, or other industrial uses which are usually controlled operations; relatively clean, quiet, and free of objectionable or hazardous elements such as smoke, noise, odor, or dust, operating and storing within enclosed structures; and generating little industrial traffic and no nuisances.

#### MANUFACTURING, EXTRACTIVE:

Any mining, quarrying, excavating processing, storing, separating, cleaning, or marketing of any mineral natural resource.

#### MANUFACTURED HOME:

Any non-selfpropelled vehicle transportable in one or more sections, which in the traveling mode, is eight feet or more in width or forty body feet or more in length or, when erected on site, is three hundred twenty or more square feet, and which is built on a permanent chassis and originally designed to be used as a dwelling with or without a permanent foundation when connected to the required utilities, and includes the plumbing, heating, air conditioning, and electrical systems contained therein. Any such structure as defined in the preceding sentence shall be a Manufactured Home for purposes of this resolution whether or not such structure is subject to taxation under Section 4503.06 of the Ohio Revised Code or its successor provisions as a manufactured home, and whether or not such structure is permanently attached to a site and no longer has the potential for mobility, by reason of, but not limited to, lack of surrender of any manufactured home title, physical alteration such as removal of towing tongue, and/or situation on property owned by the owner of such structure. Calculations used to determine the number of square feet in a structure are based on the structure's exterior dimensions measured at the largest horizontal projections when erected on site. These dimensions include all expandable rooms, cabinets, and other projections containing interior space, but do not include bay windows.

## MANUFACTURED HOME PARK:

Any tract of land upon which three or more "manufactured homes" as defined in this resolution, used for habitation are parked, either free of charge or for revenue purposes and includes any roadway, building, structure, vehicle, or enclosure used or intended for use as a part of the facilities of such park. A tract of land which is subdivided and where the individual lots are not for rent or rented but are for sale or sold for the purpose of installation of manufactured homes on the lots, is not a manufactured home park even though three or more manufactured homes are parked thereon if the roadways are dedicated to the local government authority. "Manufactured home park" does not include any tract of land used solely for the storage or display for sale of manufactured homes.

## NON-CONFORMITIES:

A building, structure or use of land existing at the time of enactment of this resolution and which does not conform to the regulations of the district or zone in which it is situated.

## NURSERY, NURSING HOME:

A home or facility for the care and treatment of babies, children, pensioners, or elderly people.

#### NURSERY, PLANT MATERIALS:

Land, building, structure, or combination thereof for the storage, cultivation, transplanting of live trees, shrubs, or plants offered for retail sale on the premises including products used for gardening or landscaping.

## OCCUPANCY PERMIT:

When a building is being altered, enlarged, constructed, or reconstructed, its owner or agent shall apply to the zoning inspector for a certificate of occupancy before the intended occupant resumes use of or moves into the designated structure. If the structure has had occupants while being altered or enlarged, only the <u>new sections</u> will be involved in the occupancy permit.

#### OPEN SPACE:

An area substantially open to the sky which may be on the same lot with a building. The area may include, along with the natural environmental features, water areas, swimming pools, and tennis courts, any other recreational facilities that the Zoning Commission deems permissive. Streets, parking areas, structures for habitation, and the like shall not be included.

### PARKING SPACE, OFF-STREET:

For the purpose of this resolution, an off-street parking space shall consist of an area adequate for parking an automobile with room for opening doors on both sides, together with properly related access to a public street or alley

いがいふしがたく ほしんびきゅう

and maneuvering room, but shall be located totally outside of any street or alley right-of-way.

## PERFORMANCE BOND OR SURETY BOND:)

An agreement by a subdivider or developer with the Board of Township Trustees for the amount of the estimated construction cost guaranteeing the completion of physical improvements according to plans and specifications within the time prescribed by the subdivider's agreement.

#### PERSONAL SERVICES:

Any enterprise conducted for gain which primarily offers services to the general public such as shoe repair, watch repair, barber shops, beauty parlors, and similar activities.

### PROFESSIONAL ACTIVITIES:

The use of offices and related spaces for such professional services as are provide by medical practitioners, lawyers, architects, and engineers, and similar professions.

## PUBLIC SERVICE FACILITY:

The erection, construction, alteration, operation, or maintenace of buildings, power plants, or substations, water treatment plants or pumping stations, sewage disposal or pumping plants and other similar public service structures by a public utility, by a railroad, whether publicly or privately owned, or by an other governmental agency, including the furnishing of electrical, gas, rail transport, communication, public water and sewage services.

#### PUBLIC USES:

Public parks, schools, administrative and cultural buildings and structures, not including public land or buildings devoted solely to the storage and maintenance of equipment and materials, & public service facilities.

## PUBLIC WAY:

An alley, avenue, boulevard, bridge channel, ditch, easement, expressway, freeway, highway, land, parkway, right-of-way, road, sidewalk, street, subway, tunnel viaduct, walk, bicycle path; or other ways in which the general public or a public entity have a right, or which are dedicated, whether improved or not.

#### QUASIPUBLIC USE:

Churches, sunday schools, parochial schools, colleges, hospitals, and other facilities of an educational, religious, charitable, philanthropic, or non-profit nature.

#### **RECREATION CAMP:**

An area of land on which two or more recreational vehicles, tents or other similar temporary recreational structures are regularly accommodated with or without charge, including any building, structure, or fixture of equipment that is used or intended to be used in connection with providing such accommodations.

#### **RECREATION FACILITIES:**

Public or private facilities that may be classified as either "extensive" or "intensive" depending upon the scope of services offered and the extent of use. Extensive facilities generally require and utilize considerable areas of land and include, but need not be limited to hunting, fishing, and riding clubs and parks. Intensive facilities generally require less land (used more intensively) and include, but need not be limited to, miniature golf courses, amusement parks, stadiums, and bowling alleys.

### **RECREATIONAL VEHICLE:**

A vehicular, portable structure built on or carried on a chassis, designed to be used as a temporary dwelling for travel and recreational purposes, having a body width not exceeding eight and one-half (8.5) feet and a length not exceeding 40 feet (max. of 400 sq.ft. of living area). Representative of this type of unit is:

The second second is the present of the manual second

- 1. Travel trailer
- 2. Tent or pop-up trailer

3. Motor home

4. Fifth wheel trailer

5. Pick-up camper

6. Van camper

Converted school and commercial passenger buses are sometimes used as recreational vehicles but do not carry the seal of the RECREATIONAL VEHICLE organization. In some instances, a simple <u>tent</u> is also considered a Recreational Vehicle.

#### RESEARCH ACTIVITIES:

Research, development, and testing related to such fields as chemical, pharmaceutical, medical, electrical, transportation, and engineering. All research, testing, and development shall be carried on within entirely enclosed buildings, and no noise, smoke, glare, vibration, or odor shall be detected outside of said building.

## RIGHT-OF-WAY:

A strip of land taken or dedicated for use as a public way. In addition to the roadway, it normally incorporates the curbs, lawn strips, sidewalks, lighting, and drainage facilities and may include special features (required by the topography or treatment) such as grade separation, landscape areas, viaducts, and bridges.

## SCRAP METAL PROCESSING FACILITY:

An establishment having facilities for processing iron, steel, or non-ferrous scrap and whose principal product is scrap iron and steel or non-ferrous scrap for sale for remelting purposes.

#### SEAT:

For the purposes of determining the number of off-street parking spaces for certain uses, the number of seats is the number of seating units installed or indicated, or each twenty-four (24) lineal inches of benches, pews, or space for loose chairs.

#### SETBACK LINE:

A line established by the zoning resolution, generally parallel with and measured from the lot line, defining the limits of a yard in which no building, other than accessory building, or structure may be located above ground, except as may be provided in said code.

#### SEWERS, CENTRAL OR GROUP:

An approved sewage disposal system which provides a collection network and disposal system and central sewage treatment facility for a single development, community, or region.

#### SEWERS, ON-SITE:

A septic tank or similar installation on an individual lot which utilizes an aerobic bacteriological process or equally satisfactory process for the elimination of sewage and provides for the proper and safe disposal of the effluent, subject to the approval of health and sanitation officials having jurisdiction.

## SIDEWALK:

That portion of the road right-of-way outside the roadway, which is improved for the use of pedestrian traffic.

#### SIGNS:

Any device designated to inform or attract the attention of persons not on the premises on which the sign is located.

 Sign, On-Premises: Any sign related to a business or profession conducted, or a commodity or service sold or offered upon the premises where such sign is located.

2. Sign, Off-Premises: Any sign unrelated to a business or profession conducted, or to a commodity or service sold or offered upon the premises where such sign is located.

3. Sign, Illuminated: Any sign illuminated by electricity, gas, or other artificial light including reflection or phosphorescent light.

4. Sign, Lighting Device: Any light, string of lights, or group of lights located or arranged so as to cast illumination on a sign.

5. Sign, Projecting: Any sign which projects from the exterior of a building.

#### STORY:

That part of a building between the surface of a floor and the ceiling immediately above.

#### STRUCTURE:

1ª

Anything constructed or erected, the use of which requires location on the ground, or attachment to something having a fixed location on the ground. Among other things, structures include buildings, manufactured homes, walls, fences, and billboards.

SUPPLY YARDS:

A commercial establishment storing and offering for sale building supplies, steel supplies, coal, heavy equipment, feed and grain, and similar goods.

## SWIMMING POOL:

A pool, pond, lake, or open tank containing at least 1.5 feet of water at any point and maintained by the owner or manager.

1. Private: Exclusively used without paying an additional charge for admission by the residents and quests of a single household, a multi-family development, or a community, the members and guests of a club, or the patrons of a motel or hotel; an accessory use.

2. Community: Operated with a charge for admission; a primary use.

#### THOROUGHFARE, STREET, OR ROAD:

The full width between property lines bounding every public way of whatever nature, with a part thereof to be used for vehicular traffic and designated as follows:

1. Alley: A minor street used primarily for vehicular service access to the back or side of properties abutting on another street.

2. Arterial Street: A general term denoting a highway primarily for through traffic, carrying heavy loads and large volume of traffic, usually on a continuous route.

3. Collector Street: A thoroughfare, whether within a residential, industrial, commercial, or other type of development, which primarily carries traffic from local streets to arterial streets, including the principal entrance and circulation routes within residential subdivisions.

4. Cul-de-Sac: A local street of relatively short length with one end open to traffic and the other end terminating in a vehicular turnaround.

5. Dead-end Street: A street temporarily having only one (1) outlet for vehicular traffic and intended to be extended or continued in the future.

6. Local Street: A street primarily for providing access to residential or other abutting property.

7. Loop Street: A type of local street, each end of which terminates at an intersection with the same arterial or collector street, and whose principal radius points of the one hundred and eighty (180) degree system of turns are not more than one thousand (1000) feet from said arterial or collector street, nor normally more than six hundred (600) feet from each other.

8. Marginal Access Street: A local or collector street, parallel and adjacent to an arterial or collector street, providing access to abutting properties and protection from arterial or collector streets. (Also called Frontage Street)

THROUGH LOT: See Lot Types

#### TIME SHARING:

A land-use concept which involves the transfer of ownership by deed of an undivided fee interest (share) in property to an individual or group of individuals for the use, occupancy, or possession of which circulates among owners according to a fixed or floating time basis.

TRANSPORTATION, DIRECTOR OF: The Director of the Ohio Department of Transportation.

#### USE:

The specific purpose for which land or a building is designated, arranged, intended, or for which it is or may be occupied or maintained.

#### VARIANCE:

A variance is a modification of the strict terms of the relevant regulations where such modification will not be contrary to the public interest and where owing to conditions peculiar to the property and not the result of the action of the applicant, a literal enforcement of the regulations would result in unnecessary and undue hardship.

#### VETERINARY ANIMAL HOSPITAL OR CLINIC:

A place used for the care, grooming, diagnosis, and treatment of sick, ailing, infirm, or injured animals, and those who are in need of medical or surgical attention, and may include overnight accommodations on the premises for the treatment, observation and/or recuperation. It may also include boarding that is incidental to the primary activity.

## VICINITY MAP:

A drawing located on the plat which sets forth by dimensions or other means, the relationship of the proposed subdivision or use to other nearby developments or landmarks and community facilities and services within the general area in order to better locate and orient the area in question.

#### WALKWAY:

A public way, four (4) feet or more in width, for pedestrian use only, whether along the side of a road or not.

#### YARD:

A required open space other than a court unoccupied and unobstructed by any structure or portion of a structure from three (3) feet above the general ground level of the graded lot upward; provided, accessories, ornaments, and furniture may be permitted in any yard, subject to height limitations and requirements limiting obsruction of visibility.

1. Yard, Front: A yard extending between side lot lines across the front of a lot and from the front lot line to the front of the principal building.

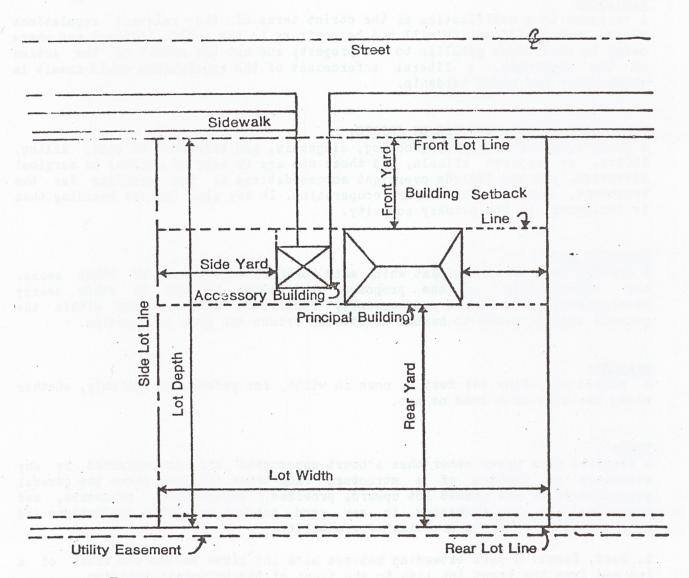
2. Yard, Rear: A yard extending between the side lot lines across the rear of a lot and from the rear lot line to the rear of the principal building.

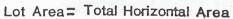
3. Yard, Side: A yard extending from the principal building to the side lot line on both sides of the principal building between the lines establishing the front and rear yards.

Note: See Figures 1 & 2, Article 2

#### ZONING PERMIT:

A document issued by the Zoning Inspector authorizing the use of lots, structures, uses of land and structures, and the characteristics of the uses.

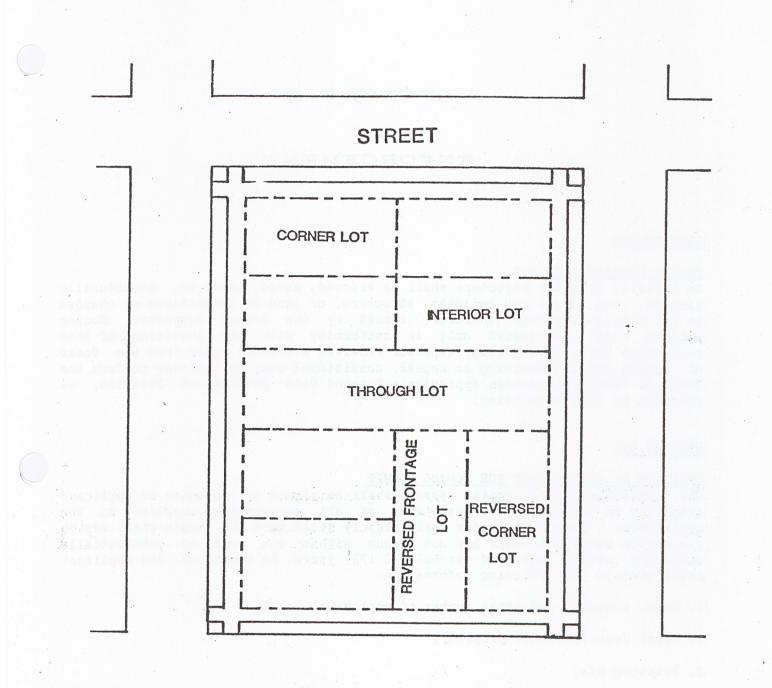




Lot Coverage = Per Cent of Lot Occupied by Building

# LOT TERMS

Fig. 1



## TYPES OF LOTS

Fig. 2

## ARTICLE 3

## ENFORCEMENT

## SECTION 300

## ZONING PERMITS REQUIRED

No building or other structure shall be erected, moved, added to, structurally altered, nor shall any building, structure, or land be established or changed in use without a permit therefor, issued by the Zoning Inspector. Zoning permits shall be issued only in conformity with the provisions of this resolution unless the Zoning Inspector receives a written order from the Board of Zoning Appeals deciding an appeal, conditional use, or variance or from the Board of Township Trustees approving a Planned Unit Development District, as provided by this Resolution.

## SECTION 301

#### CONTENTS OF APPLICATION FOR ZONING PERMIT

The application for zoning permit shall be signed by the owner or applicant attesting to the truth and exactness of all information supplied on the application. Each application shall clearly state that the permit shall expire and may be revoked if work has not begun within one year or substantially completed within two and one-half (2 1/2) years. At a minimum, the applicant shall contain the following information:

1. Name, address, and phone number of applicant;

2. Legal description of property;

3. Existing use;

4. Proposed use;

5. Zoning district;

6. Plans in triplicate drawn to scale, showing the actual dimensions and the shape of the lot to be built upon; the exact size and location of existing buildings on the lot, if any; and the location and dimensions of the proposed buildings or alteration;

7. Building heights;

8. Number of off-street parking spaces or loading berths;

9. Number of dwelling units;

10. Such other matters as may be necessary to determine conformance with, and provide for the enforcement of this resolution.

## SECTION 302

#### APPROVAL OF ZONING PERMIT

Within thirty (30) days after the receipt of an application, the Zoning Inspector shall either approve or disapprove the application in conformance with the provisions of this resolution. All zoning permits shall, however, be conditional upon the commencement of work within one year. One copy of the plans shall be returned to the applicant by the Zoning Inspector, after the Zoning Inspector shall have marked such copy either as approved or disapproved and attested to same by his signature on such copy. One copy of plans, similarly marked, shall be retained by the Zoning Inspector. The Zoning Inspector shall issue a placard, to be posted in a conspicuous place on the property in question, attesting to the fact that the use or alteration is in conformance with the provisions of this resolution.

## SECTION 303

## SUBMISSION TO DIRECTOR OF TRANSPORTATION

Before any zoning permit is issued affecting any land within three-hundred (300) feet of the centerline of a proposed new highway or a highway for which changes are proposed as described in the certification to local officials by the Director of Transportation or any land within a radius of five-hundred (500) feet from the point of intersection of said centerline with any public road or highway, the Zoning Inspector shall give notice, by registered mail to the Director of Transportation that he shall not issue a zoning permit for one-hundred twenty (120) days from the date the notice is received by the Director of Transportation. If the Director of Transportation notifies the Zoning Inspector that he shall proceed to acquire the land needed, then the Zoning Inspector shall refuse to issue the zoning permit. If the Director of Transportation notifies the Zoning Inspector that acquisition at this time is not in the public interest or upon the expiration of the one-hundred twenty (120) day period of any extension thereof agreed upon the Director of Transportation and the property owner, the Zoning Inspector shall, if the application is in conformance with all provisions of this resolution, issue the zoning permit.

## SECTION 304

## EXPIRATION OF ZONING PERMIT

If the work described in any zoning permit has not begun within one year from the date of issuance thereof, said permit shall expire; it shall be revoked by the Zoning Inspector; and written notice thereof shall e given to the persons affected. If the work described in any zoning permit has not been substantially completed within two and one-half (2 1/2) years of the date of issuance thereof, said permit shall expire and be revoked by the Zoning Inspector, and written notice thereof shall be given to the persons affected, together with notice that further work as described in the cancelled permit shall not proceed unless and until a new zoning permit has been obtained or extension granted.

#### SECTION 310

#### FAILURE TO OBTAIN A ZONING PERMIT

Failure to obtain a zoning permit shall be a violation of this resolution and punishable under Section 340 of this resolution.

#### SECTION 320

## CONSTRUCTION AND USE TO BE AS PROVIDED IN APPLICATIONS, PLANS, PERMITS, AND CERTIFICATES

Zoning permits issued on the basis of plans and applications approved by the Zoning Inspector authorizes only the use, and arrangement, set forth in such approved plans and applications or amendments thereto, and no other use, arrangement, or construction. Use, arrangement, or construction contrary to that authorized shall be deemed a violation of this resolution, and punishable as provided in Section 340 of this resolution.

## SECTION 330

## COMPLAINTS REGARDING VIOLATIONS

Whenever a violation of this resolution occurs, or is alleged to have occurred, any person may file a written complaint. Such complaint stating fully the causes and basis thereof shall be filed with the Zoning Inspector. The Zoning Inspector shall record properly such complaint, immediately investigate, and take action thereon as provided by this resolution.

#### SECTION 340

#### PENALTIES FOR VIOLATION

Violation of the provisions of this resolution or failure to comply with any of its requirements, including violations of conditions and safeguards established in various sections of this resolution shall constitute a misdemeanor. Any person who violates this resolution or fails to comply with any of its requirements shall upon conviction thereof be fined not more than one-hundred (100) dollars or imprisoned for not more than thirty (30) days, or both, and in addition shall pay all costs and expenses involved in the case. Each day such violation continues after receipt of a violation notice, shall be considered a separate offense. The owner or tenant of any building, structure, premises, or part thereof, and any architect, builder, contractor, agent, or other person who commits, participates in, assists in, or maintains such violation may each be found guilty of a separate offense and suffer the penalties herein provided. Nothing herein contained shall prevent the Township from taking such other lawful action as is necessary to prevent or remedy any violation.

## SECTION 350

## SCHEDULE OF FEES, CHARGES, AND EXPENSES

The Board of Township Trustees shall by resolution establish a schedule of fees, charges, and expenses and a collection procedure for zoning permits, amendments, appeals, variances, conditional use permits, plan approvals, and other matters pertaining to the administration and enforcement of this resolution requiring investigations, inspections, legal advertising, postage, and other expenses. The schedule of fees shall be posted in the office of the Zoning Inspector, and may be altered or amended only by the Board of Township Trustees. Until all applicable fees, charges, and expenses have been paid in full, no action shall be taken on any application or appeal.

a service descent and the service state the service of the service

and the set of particular an approximation of the set o

Service and when the state of the could be the adapted and the state of the

23

## ARTICLE 4

## NON-CONFORMITIES

#### SECTION 400

#### INTENT

Within the districts established by this resolution or amendments that may later be adopted there exists lots, uses of land, structures, and uses of structures and land in combination which were lawful before this resolution was passed or amended, but which would be prohibited, regulated, or restricted under the terms of this resolution or future amendments. It is the intent of this resolution to permit these non-conformities to continue until they are removed, but not to encourage their survival. It is further the intent of this resolution that non-conformities shall not be enlarged upon, expanded or extended, nor be used as grounds for adding other structures or uses prohibited elsewhere in the same district.

#### SECTION 410

## INCOMPATIBILITY OF NON-CONFORMITIES

Non-conformities are declared by this resolution to be incompatible with permitted uses in the districts in which such use is located. A non-conforming use of a structure, a non-conforming use of land, or a non-conforming use of a structure and land in combination shall not be extended or enlarged after passage of this resolution by attachment on a building or premises of additional signs intended to be seen from off the premises, or by the addition of other uses of a nature which would be generally prohibited in the district in which such use is located.

## SECTION 420

#### AVOIDANCE OF UNDUE HARDSHIP

To avoid undue hardship, nothing in this resolution shall be deemed to require a change in the plans, construction, or designated use of any building on which actual construction was lawfully begun prior to the effective date of adoption or amendment of this resolution and upon which actual building construction has been carried on diligently. Actual construction is hereby defined to include the placing of construction materials in permanent position and fastened in a permanent manner. Where demolition or removal of an existing building has been substantially begun preparatory to rebuilding, such demolition or removal shall be deemed to be actual construction, provided that the work shall be carried out diligently.

### SECTION 430

#### SINGLE NON-CONFORMING LOTS OF RECORD

In any district in which single-family dwellings are permitted, a single-family dwelling and customary accessory buildings may be erected on any single lot of record at the effective date of adoption or amendment of this resolution, notwithstanding limitations imposed by other provisions of this resolution. Such lot must be in separate ownership and not of continuous frontage with other lots in the same ownership. This provision shall apply even though such lot fails to meet the requirements for area or width, or both, that are generally applicable in the district, provided that yard dimensions and requirements other than those applying to area or width, or both, of the lot shall conform to the regulations for the district in which such lot is located. Variances of requirements listed in Articles 9 and 10 of this resolution other than lot area or lot width shall be obtained only through action of the Board of Zoning Appeals as provided in Sections 540 through 549.

#### SECTION 431

## NON-CONFORMING LOTS OF RECORD IN COMBINATION

If two or more lots or a combination of lots and portions of lots with continuous frontage in single ownership are of record at the time of passage or amendment of this resolution and if all or part of the lots with no buildings do not meet the requirements established for lot width and area, the lands involved shall be considered to be an undivided parcel for the purposes of this resolution and no portion of said parcel shall be used or sold in a manner which diminishes compliance with lot width and area requirements established by this resolution, nor shall any division of any parcel be made which creates a lot with a width or area below the requirements established in this resolution.

#### SECTION 440

## NON-CONFORMING USES OF LAND

Where, at the time of adoption of this resolution, lawful uses of land exist which would not be permitted by the regulations imposed by this resolution, the uses may be continued so long as they remain otherwise lawful, provided:

1. No such non-conforming uses shall be enlarged or increased, nor extended to occupy a greater area of land than was occupied at the effective date of adoption or amendment of this resolution.

2. No such non-conforming uses shall be moved in whole or in part to any portion of the lot or parcel other than that occupied by such uses at the effective date of adoption or amendment of this resolution;

3. If any such non-conforming uses of land are discontinued or abandoned for more than two (2) years (except when government action impedes access to the premises), any subsequent use of such land shall conform to the regulations specified by this resolution for the district in which such land is located;

25

4. No additional structure not conforming to the requirements of this resolution shall be erected in connection with such non-conforming use of land.

## SECTION 450

#### NON-CONFORMING STRUCTURES

Where a lawful structure exists at the effective date of adoption or amendment of this resolution that could not be built under the terms of this resolution by reason of restrictions on area, lot coverage, height, yards, its location on the lot, bulk, or other requirements concerning the structure, such structure may be continued so long as it remains otherwise lawful, subject to the following provisions:

1. No such non-conforming structure may be enlarged or altered in any way which increases its non-conformity, but any structure or portion thereof may be altered to decreae its non-conformity;

2. Should such non-conforming structure or non-conforming portion of structure be destroyed by any means, it shall not be reconstructed except in conformity with the provisions of this resolution;

3. Should such structure be moved for any reason for any distance whatever, it shall thereafter conform to the regulations for the district in which it is located after it is moved.

## SECTION 460

## NON-CONFORMING USES OF STRUCTURES OR OF STRUCTURES AND LAND IN COMBINATION

If a lawful use involving individual structures, or of a structure and land in combination, exists at the effective date of adoption or amendment of this resolution that would not be allowed in the district under the terms of this resolution, the lawful use may be continued so long as it remains otherwise lawful, subject to the following provisions:

1. No existing structure devoted to a use not permitted by this resolution in the district in which it is located shall be enlarged, extended, constructed, recostructed, moved, or structurally altered except in changing the use of the structure to a use permitted in the district in which it is located;

2. Any non-conforming use may be extended throughout any parts of a building which were manifestly arranged or designed for such use at the time of adoption or amendment of this resolution, but no such use shall be extended to occupy any land outside such building;

3. If no structural alterations are made, any non-conforming use of a structure or structure and land, may, upon appeal to the Board of Zoning Appeals, be changed to another non-conforming use provided that the Board of Zoning Appeals shall find that the proposed use is equally appropriate or more appropriate to the district than the existing non-conforming use. In permitting such change, the Board of Zoning Appeals may require appropriate conditions and safeguards in accord with other provisions of this resolution;

4. Any structure, or structure and land in combination, in or on which a non-conforming use is superseded by a permitted use, shall thereafter conform to the regulations for the district, and the non-conforming use may not thereafter be resumed;

5. When a non-conforming use of a structure, or structure and land in combination is discontinued or abandoned for more than two (2) years (except when government action impedes access to the premises), the structure or structure and land in combination, shall not thereafter be used except in conformity with the regulations of the district in which it is located;

6. Where non-conforming use status applies to a structure and land in combination, removal or destruction of the structure shall eliminate the non-conforming status of the land.

#### SECTION 470

#### REPAIRS AND MAINTENANCE

On any non-conforming structure or portion of a structure containing a non-conforming use, work may be done on ordinary repairs, or on repair or replacement of non-bearing walls, fixtures, wiring, or plumbing, provided that the cubic content existing when it became non-conforming shall not be increased. Nothing in this section shall be deemed to prevent the strengthening or restoring to a safe condition of any building or part thereof declared to be unsafe by any official charged with protecting the public safety, upon order of such official.

## SECTION 480

## USES UNDER CONDITIONAL USE PROVISIONS NOT NON-CONFORMING USES

Any use which is permitted as a conditional use in a district under the terms of this resolution shall not be deemed a non-conforming use in such district, but shall without further action be considered a conforming use.

## ARTICLE 5

## ADMINISTRATION

## SECTION 500

## OFFICE OF ZONING INSPECTOR CREATED

A Zoning Inspector designated by the Board of Township Trustees shall administer and enforce this resolution. The Zoning Inspector may be provided with the assistance of such other persons as the Board of Township Trustees may direct. The Township Zoning Inspector, before entering upon these duties, shall give bond as specified in Section 519.161, Ohio Revised Code.

#### SECTION 501

## DUTIES OF ZONING INSPECTOR

For the purpose of this resolution, the Zoning Inspector shall have the following duties:

1. Upon finding that any of the provisions of this resolution are being violated, the Zoning Inspector shall notify in writing the person responsible for such violation(s), ordering the action necessary to correct such violation;

2. Order discontinuance of illegal uses of land, buildings, or structures;

3. Order removal of illegal buildings or structures or illegal additions or structural alterations;

4. Order discontinuance of any illegal work being done;

5. Take any other action authorized by this resolution to ensure compliance with or to prevent violation(s) of this resolution. This may include the issuance of and action on zoning permits and such similar administrative duties as are permissible under the law.

## SECTION 510

## PROCEEDINGS OF ZONING COMMISSION

The Commission shall adopt rules necessary to the conduct of its affairs in keeping with the provisions of this resolution. Meetings shall be held at the call of the chairman and at such other times as the Commission may determine. All meetings shall be open to the public. The Commission shall keep minutes of its proceedings showing the vote of each member upon each question, or if absent or failing to vote, indicating such fact, and shall keep records of its examinations and other official actions all of which shall be a public record and be immediately filed in the office of the Commission.

## SECTION 511

#### DUTIES OF ZONING COMMISSION

For the purpose of this resolution the Commission shall have the following duties:

1. Initiate proposed amendments to this resolution;

2. Review all proposed amendments to this resolution and make recommendations to the Board of Township Trustees as specified in Article 6;

3. Review all planned unit developments and make recommendations to the Board of Township Trustees as provided in Article 13.

#### SECTION 520

#### BOARD OF ZONING APPEALS CREATED

A Board of Zoning Appeals is hereby created, which shall consist of five (5) members to be appointed by the Board of Township Trustees each for a term of five (5) years, except that the initial appointments shall be one (1) member each for one (1), two (2), three (3), four (4), and five (5) year terms. Each member shall be a resident of the Township. Members of the Board may be removed from office by the Board of Township Trustees for cause upon written charges and after public hearing. Vacancies shall be filled by appointment by the Board of Township Trustees for the member affected.

#### SECTION 521

## PROCEEDINGS OF THE BOARD OF ZONING APPEALS

The Board shall adopt rules necessary to the conduct of its affairs in keeping with the provisions of this resolution. Meetings shall be held at the call of the chairman and at such other times as the Board may determine. The chairman, or in his absence the acting chairman, may administer oaths and compel the attendance of witnesses. All meetings shall be open to the public. The Board shall keep minutes of its proceedings, showing the vote of each member upon each question, or if absent or failing to vote, indicating such fact, and shall keep records of its examinations and other official actions, all of which shall be a public record and be immediately filed in the office of the Board.

SECTION 522

#### POWERS OF THE BOARD OF ZONING APPEALS

In exercising its powers, the Board may, in conformity with the terms of this resolution, reverse or affirm, wholly or partly, or modify the order,

requirement, decision, or determination appealed from and may make such order, requirement, decision, or determination as ought to be made, and to that end has all powers of the Zoning Inspector from whom the appeal is taken.

For the purpose of this resolution the Board has the following specific responsibilities:

1. To hear and decide appeals where it is alleged there is an error in any order, requirement, decision, interpretation, or determination made by the Zoning Inspector;

2. To authorize, upon appeal, in specific cases, such variance from the terms of this resolution as will not be contrary to the public interest, where, owning to the special conditions, a literal enforcement of this resolution will result in unnecessary hardship, and so that the spirit of this resolution shall be observed and substantial justice done;

3. To grant conditional use permits for the use of land, buildings, or other structures if such uses are specified in the Official Schedule of District Regulations and under the conditions specified in Article 9 and such additional safeguards as will uphold the intent of this resolution;

4. Revoke an authorized variance or conditional zoning certificate granted for the extraction of minerals, if any condition of the variance or certificate is violated.

#### SECTION 530

the second states of the second states and the second states and the second states and the second states and the

## DUTIES OF ZONING INSPECTOR, BOARD OF ZONING APPEALS, LEGISLATIVE AUTHORITY AND COURTS ON MATTERS OF APPEAL

It is the intent of this resolution that all questions of interpretation and enforcement shall be first presented to the Zoning Inspector, and that such questions shall be presented to the Board only on appeal from the decision of the Zoning Inspector, and that recourse from the decisions of the Board shall be to the courts as provided by law. It is further the intent of this resolution that the duties of the Board of Township Trustees in connection with this resolution shall not include hearing and deciding questions of interpretation and enforcement that may arise. The procedure for deciding such questions shall be as stated in this section and this resolution. Under this resolution the Board of Township Trustees shall have only the duties of considering and adopting or rejecting proposed amendments or, the repeal of this resolution as provided by law, and of establishing a schedule of fees and charges as stated in Section 350 of this resolution. Nothing in this resolution shall be interpreted to prevent any official of the Township from appealing a decision of the Board to the courts as provided in Chapters 2505 and 2506 of the Ohio Revised Code. Any such appeal shall be made within ten (10) days of the Board's written decision.

SECTION 540

## PROCEDURE AND REQUIREMENTS FOR APPEALS AND VARIANCES

Appeals and variances shall conform to the procedures and requirements of Sections 541-549, inclusive, of this resolution. As specified in Section 522, the Board of Zoning Appeals has appellate jurisdiction relative to appeals and variances.

#### SECTION 541

## APPEALS

Appeals to the Board of Zoning Appeals concerning interpretation or administration of this resolution may be taken by any person aggrieved or by any officer or bureau of the legislative authority of the Township affected by any decision of the Zoning Inspector. Such appeal shall be taken within twenty (20) days after the decision by filing, with the Zoning Inspector and with the Board of Zoning Appeals, a notice of appeal specifying the grounds upon which the appeal is being taken. The Zoning Inspector shall transmit to the Board of Zoning Appeals all the papers constituting the record upon which the action appealed from was taken.

#### SECTION 542

## STAY OF PROCEEDINGS

An appeal stays all proceedings in furtherance of the action appealed from, unless the Zoning Inspector from whom the appeal is taken certifies to the Board of Zoning Appeals after the notice of appeal is filed with him, that by reason of facts stated in the application, a stay would, in his opinion, cause imminent peril to life and property. In such case, proceedings shall not be stayed other than by a restraining order which may be granted by the Board of Zoning Appeals or by a court of record on application, on notice to the Zoning Inspector from whom the appeal is taken on due cause shown.

## SECTION 543

#### VARIANCES

The Board of Zoning Appeals may authorize upon appeal in specific cases such variance from the terms of this resolution as will not be contrary to the public interest where, owing to special conditions, a literal enforcement of the provisions of this resolution would result in unnecessary hardship. No non-conforming use of neighboring lands, structures, or buildings in the same district and no permitted or non-conforming use of lands, structures, or buildings in other districts shall be considered grounds for issuance of a variance. Variances shall not be granted on the grounds of convenience or profit, but only where strict application of the provisions of this resolution would result in unnecessary hardship.

SECTION 544

#### APPLICATION AND STANDARDS FOR VARIANCES

A variance from the terms of this resolution shall not be granted by the Board of Zoning Appeals unless and until a written application for a variance is submitted to the Zoning Inspector and the Board of Zoning Appeals containing:

1. Name, address, and phone number of applicants;

2. Legal description of property;

3. Description of nature of variance requested;

4. A narrative statement demonstrating that the requested variance conforms to the following standards:

a. That special conditions and circumstances exist which are peculiar to the land, structure, or building involved and which are not applicable to other lands, structures, or buildings in the same district;

b. That a literal interpretation of the provisions of this resolution would deprive the applicant of rights commonly enjoyed by other properties in the same district under the terms of this resolution;

c. That special conditions and circumstances do not result from the actions of the applicant;

d. That granting the variance requested will not confer on the applicant any special privilege that is denied by this resolution to other lands, structures, or buildings in the same district.

A variance shall not be granted unless the Board makes specific findings of fact based directly on the particular evidence presented to it, which support conclusions that the standards and conditions imposed by subsection 4 of this section have been met by the applicant.

## SECTION 545

Parale May

#### SUPPLEMENTARY CONDITIONS AND SAFEGUARDS

Under no circumstances shall the Board of Zoning Appeals grant an appeal or variance to allow a use not permissible under the terms of this resolution in the distict involved, or any use expressly or by implication prohibited by the terms of this resolution in said district. In granting any appeal or variance, the Board of Zoning Appeals may prescribe appropriate conditions and safeguards in conformity with this resolution. Violation of such conditions and safeguards, when made a part of the terms under which the appeal or variance is granted, shall be deemed a violation of this resolution and punishable under Section 340 of this resolution.

SECTION 546

## PUBLIC HEARING BY THE BOARD OF ZONING APPEALS

The Board of Zoning Appeals shall hold a public hearing within twenty (20) days after the receipt of an application for an appeal or variance from the Zoning Inspector or an applicant.

## SECTION 547

## NOTICE OF PUBLIC HEARING IN NEWSPAPER

Before holding the public hearing required in Section 546, notice of such hearing shall be given in one or more newspapers of general circulation of the Township at least ten (10) days before the date of said hearing. The notice shall set forth the time and place of the public hearing, and the nature of the proposed appeal or variance.

## SECTION 548

#### NOTICE TO PARTIES IN INTEREST

Before holding the public hearing required in Section 546, written notice of such hearing shall be mailed by the Chairman of the Board of Zoning Appeals, by first class mail, at least ten (10) days before the day of the hearing to all parties in interest. The notice shall contain the same information as required of notices published in newspapers as specified in Section 547.

## SECTION 549

## ACTION BY BOARD OF ZONING APPEALS

Within thirty (30) days after the public hearing required in Section 546, the Board of Zoning Appeals shall either approve, approve with supplementary conditions as specified in Section 545, or disapprove the request for appeal or variance. The Board of Zoning Appeals shall further make a finding that the reasons set forth in the application justify the granting of the variance that will make possible a reasonable use of the land, building, or structure. Appeals from Board decisions shall be made in the manner specified in Section 530.

## SECTION 560

PROCEDURE AND REQUIREMENTS FOR APPROVAL OF CONDITIONAL USE PERMITS Conditional uses shall conform to the procedures and requirements of Sections 561-568, inclusive of this resolution.

and the stand of the stand of the second second

and the second second second

## SECTION 561

#### GENERAL

It is recognized that an increasing number of new kinds of uses are appearing daily, and that many of these and some other more conventional uses possess characteristics of such unique and special nature relative to location, design, size, method of operation, circulation, and public facilities that each specific use must be considered individually. These specific uses as they are conditionally permitted under the provisions of Article 9, shall follow the procedures and requirements set forth in Sections 562-568, inclusive.

## SECTION 562

#### CONTENTS OF APPLICATION FOR CONDITIONAL USE PERMIT

An application for conditional use permit shall be filed with the Chairman of the Board of Zoning Appeals by at least one owner or lessee of property for which such conditional use is proposed. At a minimum, the application shall contain the following information:

1. Name, address, and phone number of applicant;

2. Legal description of property;

3. Description of existing use;

4. Zoning district;

5. Description of proposed conditional use;

5. A plan of the proposed site for the conditional use showing the location of all buildings, parking and loading area, traffic access and traffic circulation, open spaces, landscaping, refuse and service areas, utilities, signs, yards, and such other information as the Board may require to determine if the proposed conditional use meets the intent and requirements of this resolution;

7. A narrative statement evaluating the effects on adjoining property; the effect of such elements as noise, glare, odor, fumes and vibration on adjoining property; a discussion of the general compatibility with adjacent and other properties in the district; and the relationship of the proposed use to the comprehensive plan;

8. Such other information as may be required in Section 564.

## SECTION 563

## GENERAL STANDARDS APPLICABLE TO ALL CONDITIONAL USES

In addition to the specific requirements for conditionally permitted uses as specified in Section 564, the Board shall review the particular facts and circumstances of each proposed use in terms of the following standards and shall find adequate evidence showing that such use at the proposed location:

1. Is in fact a conditional use as established under the provisions of Article 9 and appears on the Official Schedule of District Regulations adopted by Section 910 for the zoning district involved;

2. Will be harmonious with and in accordance with the general objectives, or with any specific objective of the Township's comprehensive plan and/or zoning resolution;

3. Will be designed, constructed, operated, and maintained so as to be harmonious and appropriate in appearance with the existing or intended character of the general vicinity and that such use will not change the essential character of the same area;

4. Will not be hazardous or disturbing to existing or future neighboring uses;

5. Will be served adequately by essential public facilities and services as highways, streets, police and fire protection, drainage structures, refuse disposal, water and sewer, and schools; or that the persons or agencies responsible for the establishment of the proposed use shall be able to provide adequately any such services;

6. Will not create excessive additional requirements at public cost for public facilities and services and will not be detrimental to the economic welfare of the community;

7. Will not involve uses, activities, processes, materials, equipment and conditions of operation that will be detrimental to any persons, property, or the general welfare by reason of excessive production of traffic, noise, smoke, fumes, glare, or odors;

8. Will have vehicular approaches to the property which shall be so designed as not to create an interference with traffic on surrounding public thoroughfares;

9. Will not result in the destruction, loss, or damage of a natural, scenic, or historic feature of major importance.

#### SECTION 564

#### SPECIFIC CRITERIA FOR CONDITIONAL USES

Following is a list of specific requirements for conditionally permitted uses as specified in the Official Schedule of District Regulations:

1. All structures and activity areas should be located at least one hundred (100) feet from all property lines;

2. Loud speakers which cause a hazard or annoyance shall not be permitted;

3. All points of entrance or exit should be located no closer than two hundred (200) feet from the intersection of two arterial thoroughfares, or no closer than one hundred (100) feet from the intersection of an arterial street and a local or collector street;

4. There shall be no more than one (1) sign oriented to each abutting street identifying the activity;

5. No lighting shall constitute a nuisance and shall in no way impair safe movement of traffic on any street or highway, and no lighting shall shine directly on adjacent properties;

6. Structures should have primary access to a collector thoroughfare;

7. Such developments should have primary access to arterial thoroughfares or be located at intersections of arterial and/or collector streets;

8. Such developments should be located adjacent to non-residential uses such as churches, parks, industrial, or commercial uses;

9. Site locations should be preferred that offer natural or man-made barriers that would lessen the effect of intrusion into a residential area;

10. Such uses should be properly landscaped to be harmonious with surrounding residential uses;

11. Such structures should be located adjacent to parks and other nonresidential uses such as schools and shopping facilities where use could be made of joint parking facilities;

12. All permitted installations shall be kept in a neat and orderly condition so as to prevent injury to any single property, any individual, or to the community in general;

13. The area of use shall be completely enclosed by a six (6) foot fence and appropriately landscaped to be harmonious with surrounding properties;

14. Such uses should be located on an arterial thoroughfare, adjacent to nonresidential uses such as commerce, industry, or recreation, or adjacent to sparsely settled residential uses;

15. Truck parking areas, maneuvering lanes, and accessways to public thoroughfares shall be designed to cause no interference with the safe and convenient movement of automobile and pedestrian traffic on and adjacent to the site. The site shall not be used for the storage of trucks, and truck parking shall be limited to a time not to exceed twenty-four (24) hours;

16. Such developments should be located on or immediately adjacent to state highways;

17. Such uses shall not be conducted closer than five hundred (500) feet from any residential district, nor closer than two hundred (200) feet from any structure used for human occupancy in any other district;

18. There shall be filed with the Zoning Inspector a location map which clearly shows areas to be mined and the location of adjacent properties, roads, and

#### natural features;

19. Information shall be submitted on the anticipated depth of excavations and on depth and probable effect on the existing water table and coordinated with the Ohio Division of Water;

20. All work conducted in connection with such operations shall be done between the hours of 7:30 a.m. and 5:00p.m.;

21. All equipment and machinery shall be operated and maintained in such manner as to minimize dust, noise, and vibration. Access roads shall be maintained in dust-free condition by surfacing or other treatment as may be specified by the County Engineer;

22. There shall be filed with the Board a detailed plan for the restoration of the area to be mined which shall include the anticipated future use of the restored land, the proposed final topography indicated by contour lines of no greater interval than five feet, the type and number per acre of trees or shrubs or grass to be planted, and the location of future roads, drives, drainage courses, or other improvements contemplated;

23. All excavation shall be made either to a water producing depth, such depth to be not less than five (5) feet below the low water mark, or shall be graded or backfilled with non-noxious, non-flammable and non-combustible solids, to secure:

a. that the excavated area shall not collect and permit to remain therein stagnant water, or,

b. that the surface of such area which is not permanently submerged is graded or backfilled as necessary so as to reduce the peaks and depressions thereof--so as to produce a gently running surface that will minimize erosion due to rainfall and which will be in substantial conformity to the adjoining land area. The banks of all excavations not backfilled shall be sloped which shall not be less than three (3) feet horizontal to one (1) foot vertical and said bank shall be seeded;

24. There shall be filed with the Board of Township Trustees a bond, payable to the Township and conditioned on the faithful performance of all requirements contained in the approved restoration plan. The rate of the required bond shall be fixed by resolution of the Board of Township Trustees. The bond shall be released upon written certification of the Zoning Inspector that the restoration is complete and in compliance with the restoration plan.

25. No more than one person other than members of the family residing on the premises shall be engaged in a home occupation.

26. The use of a dwelling for a home occupation shall be clearly incidental and subordinate to its use for residential purposed by its occupants, and not more than twenty-five (25) percent of floor area of the dwelling unit shall be used in the conduct of the home occupation.

27. There shall be no change in the outside appearance of the building or premises, or other visible evidence of the conduct of a home occupation other than one sign, not exceeding four square feet in area, non-illuminated, and mounted flat against the wall of the principal building.

28. No traffic shall be generated by a home occupation in greater volume than would normally be expected in a residential neighborhood, and any need for parking generated by the conduct of such home occupation shall meet the off-street parking requirements as specified in this resolution and shall not be located in a required front yard.

29. No equipment or process shall be used in a home occupation which creates noise, vibration, glare, fumes, odors, or electrical interference detectable to the normal senses off the lot. In the case of electrical interference, no equipment or process shall be used which creates visual or audible interference in any radio or television receivers off the premises or cause fluctuations in line voltage off the premises.

## SECTION 565

#### SUPPLEMENTARY CONDITIONS AND SAFEGUARDS

In granting any conditional use, the Board may prescribe appropriate conditions and safeguards in conformity with this resolution. Violations of such conditions and safeguards, when made a part of the terms under which the conditional use is granted, shall be deemed a violation of this resolution and punishable under Section 340 of this resolution.

## SECTION 566

#### PROCEDURE FOR HEARING, NOTICE

Upon receipt of the application for a conditional use permit specified in Section 562, the Board shall hold a public hearing, publish notice in a newspaper, and give written notice to all parties in interest according to the procedures specified in Sections 546 through 548.

#### SECTION 567

#### ACTION BY THE BOARD OF ZONING APPEALS

Within thirty (30) days after the public hearing required in Section 566, the Board shall either approve, approve with supplementary conditions as specified in Section 565, or disapprove the application as presented. If the application is approved or approved with modifications, the Board shall direct the Zoning Inspector to issue a conditional use permit listing the specific conditions specified by the Board for approval. If the application is disapproved by the Board the applicant may seek relief through the Court o Common Pleas. Appeals from Board decisions shall be made in the manner specified in Section 530.

## SECTION 568

Langer Harris and

## EXPIRATION OF CONDITIONAL USE PERMIT

Prove Carlo States and the States of the

the start

A conditional use permit shall be deemed to authorize only one particular conditional use and said permit shall automatically expire if, for any reason, the conditional use shall cease for more than two (2) years.

Parts Agent

## SHEFFIELD TOWNSHIP CONDITIONAL USE SCHEDULE OF DISTRICT REGULATIONS

ZONING

(Symbols

as used

on the

Zoning

Map)

PRINCIPALLY PERMITTED USES

(Accessory uses

and essential

services are

included)

## CONDITIONALLY PERMITTED

(Permitted upon Issuance of a Conditional Use Permit after approval by the Board of Zoning Appeals)

## SPECIFIC CONDITIONAL USE CRITERIA

(As specified in Article V)

R-1 Residential

Residential Single Family Dwellings Kome Occupations Allowed 2; 4; 5; 25; 26; 27; 28; 29

Same as above

Barber, Beauty Equipment Sales & Supplies

Candy Products Manufacture

Candy Products Retail

Barber, Beauty and

other personal services

Ceramics Manufacture and Sales

Tailors, Dressmakers and Milliners

Other than Home Occupations

Funeral Homes 2; 4; 5 Non-Commercial Tennis 2; 4; 5

Courts

## ZONING DISTRICTS

(Symbols as used on the Zoning Map) PRINCIPALLY PERMITTED USES

(Accessory uses and essential services are included)

## CONDITIONALLY PERMITTED

(Permitted upon Issuance of a Conditional Use Permit after approval by the Board of Zoning Appeals)

## SPECIFIC CONDITIONAL USE CRITERIA

(As specified in Article V)

## R-2 Residential

Agriculture Single & Two Family Dwellings

Home Occupations Allowed	2; 4; 5; 25; 26; 27; 28; 29
Barber, Beauty and other personal services	Same as above
Barber, Beauty Equipment Sales & Supplies	Same as above
Candy Products Manufacture	Same as above
Candy Products Retail	Same as above
Ceramics Manufacture and Sales	Same as above
Tailors, Dressmakers and Milliners	Same as above
Other than Home Occupations	2; 4; 5
Funeral Komes	2; 4; 5
Non-Commercial Tennis Courts	2; 4; 5

## ZONING DISTRICTS

(Symbols as used on the Zoning Map) PRINCIPALLY PERMITTED USES

services are

included)

(Accessory uses and essential

## CONDITIONALLY PERMITTED

(Permitted upon Issuance of a Conditional Use Permit after approval by the Board of Zoning Appeals)

## SPECIFIC CONDITIONAL USE CRITERIA

A.

150

10

(As specified in Article V)

S-R Special Recreation All Types of Recreational Activity

Retail Business, Hotels

Motels (No automobile

services of any type)

None

C-1 Commercial

Acetylene Gas Mfg and/or storage

Enameling, Japanning, Lacquering of Metals /

Rodentcide, Insecticide & Pesticide Mixing Plant 2; 4; 5; 6; 12; 15; 21

Same as above

Same as above

C-2 Commercial

Primary Function service to motor vehicles, gasoline stations, automobile repair garages

Acetylene Gas manufacture and/or storage

Enameling, Japanning Lacquering of metals 2; 4; 5; 6; 12; 15; 21

Same as above

ZONING DISTRICTS	PRINCIPALLY PERMITTED USES		SPECIFIC CONDITIONAL USE CRITERIA
(Symbols as used on the Zoning Map)	(Accessory uses and essential services are included)	(Permitted upon Issuance of a Conditional Use Permit after approval by the Board of Zoning Appeals)	(As specified in Article V)
I Industrial	Light & Heavy Industry	Acetylene Gas Manufacture and/or storage	2; 4; 5; 6; 12; 21
·		Acid Manufacture	Same as above
		Alcohol & Alcoholic Beverages Manufacture	Same as above
		Manufacture of Gas	Same as above
		Industrial Chemical Manufacture except highly corrosive materials	Same as above
		Industries not otherwise listed, provided the industry is similar to other industries permitted in an Industrial District. Such Industry shall comply with the design control of a similar industry.	
		Rodentcide, Insecticide & Pesticide mixing plant	Same as above

Ċ

C

•

#### 歌 ZONING PRINCIPALLY CONDITIONALLY SPECIFIC CONDITIONAL USE CRITERIA DISTRICTS PERMITTED USES PERMITTED · · de (As specified in (Symbols (Accessory uses (Permitted upon Issuance of a Article V) as used and essential

Conditional Use Permit after

approval by the

Board of Zoning Appeals)

PUD Planned Unit Development

on the

Zoning

Map)

Residential, Commercial, Industrial, Public & Quasi Public Combined Unit Developments

services are

included)

None

atop tunsif bioA

意

ao tao 13 **161** O ano n' geoire in georgeoirean

antiarente filiarentea distant este bestearen eta distantearen (o<sup>l</sup>ottearen distante leitzearen (olottearen leadertearen

and the design of the design

stinties incertains

## ARTICLE 6

## AMENDMENT

## SECTION 600

## PROCEDURE FOR AMENDMENTS FOR DISTRICT CHANGES

This resolution may be amended by utilizing the procedures specified in Section 601-613, inclusive, of this resolution.

## SECTION 601

#### GENERAL

Whenever the public necessity, convenience, general welfare, or good zoning practices require, the Township Trustees may by resolution after receipt of recommendation thereon from the Zoning Commission, and subject to the procedures provided by law, amend, supplement, change or repeal the regulations, restrictions, and boundaries or classification of property.

## SECTION 602

#### INITIATION OF ZONING AMENDMENTS

Amendments to this resolution may be initiated in one of the following ways:

1. By adoption of a motion by the Zoning Commission;

2. By adoption of a resolution by the Board of Township Trustees;

 By the filing of an application by at least one (1) owner or lessee of property within the area proposed to be changed or affected by said amendment.

#### SECTION 603

#### CONTENTS OF APPLICATION

Applications for amendments to the Official Zoning Map adopted as part of this resolution by Section 700 shall contain at least the following information:

1. Name, address, and phone number of applicant;

2. Proposed amending resolution, approved as to form by the County Prosecutor;

3. Present use;

Present zoning district;

5. Proposed use;

6. Proposed zoning district;

7. A vicinity map at a scale approved by the Zoning Inspector showing property lines, thoroughfares, existing and proposed zoning, and such other items as the Zoning Inspector may require;

8. A list of all property owners and their mailing addresses who are within, contiguous to, or directly across the street from the parcel(s) proposed to be rezoned and others that may have a substantial interest in the case, except that addresses need not be included where more than ten (10) parcels are to be rezoned;

9. A statement on how the proposed amendment relates to the comprehensive plan 🖗

 A fee as established by the Board of Township Trustees according to Section 350.

Applications for amendments proposing to amend, supplement, change, or repeal portions of this resolution other than the Official Zoning Map shall include items 1, 2, 9, and 10 listed above.

#### SECTION 604

#### TRANSMITTAL TO ZONING COMMISSION

Immediately after the adoption of a resolution by the Board of Township Trustees or the filing of an application by at least one (1) owner or lessee of property, said resolution or application shall be transmitted to the Commission.

#### SECTION 605

## SUBMISSION TO COUNTY PLANNING COMMISSION

Within five (5) days after the adoption of a motion by the Commission, transmittal of a resolution by the Township Trustees, or the filing of an application by at least one (1) owner or lessee, the Zoning Commission shall transmit a copy of such motion, resolution, or application together with the text and map pertaining to the case in question to the County Planning Commission. The County Planning Commission shall recommend the approval or denial of the proposed amendment or the approval of some modification thereof and shall submit such recommendation to the Zoning Commission. Such recommendation shall be considered at the public hearing held by the Zoning Commission.

## SECTION 606

SUBMISSION TO DIRECTOR OF THE OHIO DEPARTMENT OF TRANSPORTATION

Before any zoning amendment is approved affecting any land within three hundred (300) feet of the centerline of a proposed new highway or highway for which changes are proposed as described in the certification to local officials by the Director of Transportation or within a radius of five hundred (500) feet from the point of intersection of said centerline with any public road or highway, the Commission shall give notice, by registered or certified mail to the Director of Transportation. The Zoning Commission may proceed as required by law, however, the Township Trustees shall not approve the amendment for one hundred twenty (120) days from the date the notice is received by the Director of Transportation. If the Director of Transportation notifies the Board of Township Trustees that he shall proceed to acquire any land needed, then the Board of Township Trustees shall refuse to approve the rezoning. If the Director of Transportation notifies the Board of Township Trustees that acquisition at this time is not in the public interest or upon the - expiration of the one hundred twenty (120) day period or any extension thereof agreed upon the Director of Transportation and the property owner, the Board of Township Trustees shall proceed as required by law.

#### SECTION 607

#### PUBLIC HEARING BY ZONING COMMISSION

The Zoning Commission shall schedule a public hearing after the adoption of their motion, transmittal of a resolution from the Board of Township Trustees, or the filing of an application for zoning amendment. Said hearing shall be not less then twenty (20) nor more than forty (40) days from the date of adoption of such motion, transmittal of such resolution, or the filing of such application.

#### SECTION 608

#### NOTICE OF PUBLIC HEARING IN NEWSPAPER

Before holding the public hearing as required in Section 607, notice of such hearing shall be given by the Zoning Commission by at least one (1) publication in one (1) or more newspapers of general circulation of the Township at least ten (10) days before the date of said hearing.

A. If the proposed amendment intends to rezone or redistrict ten or fewer parcels of land as listed on the County Auditor's current tax list, the published notice shall set forth the time, date, and place of the public hearing, and shall include all of the following:

 The name of the zoning commission that will be conducting the public hearing;

 A statement indicating that the motion, resolution, or application is an amendment to the zoning resolution;

3. A list of the addresses of all properties to be rezoned or redistricted by the proposed amendment and of the names of owners of these properties, as they

appear on the County Auditor's current tax list;

 The present zoning classification of property named in the proposed amendment and the proposed zoning classification of such property;

5. The time and place where the motion, resolution, or application proposing to amend the zoning resolution will be available for examination for a period of at least fifteen days prior to the public hearing;

6. The name of the person responsible for giving notice of the public hearing by publication or by mail, or by both publication and mail;

Any other information requested by the zoning commission;

8. A statement that after the conclusion of such hearing the matter will be submitted to the Board of Township Trustees for its action.

B. If the proposed amendment alters the text of the zoning resolution, or rezones or redistricts more than ten parcels of land, as listed on the County Auditor's current tax list, the published notice shall set forth the time, date, and place of the public hearing, and shall include all of the following:

 The name of the zoning commission that will be conducting the public hearing on the proposed amendment;

2. A statement indicating that the motion, application, or resolution is an amendment to the zoning resolution;

3. The time and place where the text and maps of the proposed amendment will be available for examination for a period of at least fifteen days prior to the public hearing;

 The name of the person responsible for giving notice of the public hearing by publication;

5. A statement that after the conclusion of such hearing the matter will be submitted to the Board of Township Trustees for its action;

Any other information requested by the zoning commission.

## SECTION 609

#### NOTICE TO PROPERTY OWNERS BY ZONING COMMISSION

If the proposed amendment intends to rezone or redistrict ten (10) or less parcels of land, as listed on the County Auditor's current tax list, written notice of the hearing shall be mailed by the Zoning Commission, by first class mail, at least twenty (20) days before the date of the public hearing to all owners of property within, contiguous to, and directly across the thoroughfare from such area proposed to be rezoned or redistricted to the addresses of such owners appearing on the County Auditor's current tax list. The failure to deliver the notice, as provided in this section, shall not invalidate any such amendment. The notice shall contain the same information as required of notices published in newspapers as specified in Section 608-A.

## SECTION 610

#### RECOMMENDATION BY ZONING COMMISSION

Within thirty (30) days after the public hearing required by Section 607, the Zoning Commission shall recommend to the Board of Township Trustees that the amendment be granted as requested, or it may recommend a modification of the amendment requested, or it may recommend that the amendment be not granted.

#### SECTION 611

#### PUBLIC HEARING BY BOARD OF TOWNSHIP TRUSTEES

Within thirty (30) days from the receipt of the recommendation by the Zoning Commission, the Board of Township Trustees shall hold a public hearing. Notice of such public hearing in a newspaper shall be given by the Board of Township Trustees as specified in Section 608.

#### SECTION 612

#### ACTION BY BOARD OF TOWNSHIP TRUSTEES

Within twenty (20) days after the public hearing required by Section 611, the Board of Township Trustees shall either adopt or deny the recommendation of the Zoning Commission or adopt some modification thereof. In the event the Board of Township Trustees denies or modifies the recommendation of the Commission, the unanimous vote of the Board of Township Trustees is required.

#### Section 613

#### EFFECTIVE DATE AND REFERENDUM

Such amendment adopted by the Board of Township Trustees shall become effective thirty (30) days after the date of such adoption unless within thirty (30) days after the adoption of the amendment there is presented to the Board of Township Trustees a petition, signed by a number of qualified voters residing in the unincorporated area of the Township or part thereof included in the zoning plan equal to not less than eight (8) percent of the total vote cast for all candidates for Governor in such area at the last preceding general election at which a Governor was elected, requesting the Board of Township Trustees to submit the amendment to the electors of such area, for approval or rejection, at the next primary or general election.

No amendment for which such referendum vote has been requested shall be put into effect unless a majority of the votes cast on the issue is in favor of the amendment. Upon certification by the Board of Elections that the amendment has been approved by the voters it shall take immediate effect.

## ARTICLE 7

## PROVISIONS FOR OFFICIAL ZONING MAP

#### SECTION 700

#### OFFICIAL ZONING MAP

The districts established in Article 7 of this resolution as shown on the Official Zoning Map which, together with all explanatory matter thereon, are hereby adopted as part of this resolution.

#### SECTION 710

#### IDENTIFICATION OF THE OFFICIAL ZONING MAP

The Official Zoning Map shall be identified by the signature of the Chairman of the Board of Township Trustees, attested by the Township Clerk, and bearing the seal of the Township.

#### SECTION 720

#### INTERPRETATION OF DISTRICT BOUNDARIES

Where uncertainty exists with respect to the boundaries of any of the zoning districts as shown on the Official Zoning Map, the following rules shall apply:

1. Where district boundaries are indicated as approximately following the center lines of thoroughfares or highways, street lines, or highway right-of-way lines, such center lines, street lines, or highway right-of-way lines shall be construed to be such boundaries;

2. Where district boundaries are so indicated that they aproximately follow the lot lines, such lot lines shall be construed to be said boundaries;

3. Where district boundaries are so indicated that they are approximately parallel to the center lines or street lines of streets, or the center lines or right-of-way lines of highways, such district boundaries shall be construed as being parallel thereto and at such distance therefrom as indicated on the Official Zoning Map. If no distance is given, such dimensions shall be determined by the use of the scale shown on the Official Zoning Map;

4. Where the boundary of a district follows a railroad line, such boundary shall be deemed to be located in the middle of the main tracks of said railroad line;

5. Where the boundary of a district follows a stream, lake, or other body of water, said boundary line shall be deemed to be at the limit of the jurisdiction of the Township unless otherwise indicated.

## ARTICLE 8

## ESTABLISHMENT AND PURPOSE OF DISTRICTS

#### SECTION 800

#### INTENT

The following zoning districts are hereby established for the Township of Sheffield, Ohio. For the interpretation of this resolution the zoning districts have been formulated to realize the general purposes as set forth in the preamble of this resolution. In addition, the specific purpose of each zoning district shall be as stated.

#### SECTION 810

#### RESIDENTIAL DISTRICTS

Residential districts are established to meet the purposes set forth in Sections 811-812, inclusive.

Trace - epart

## SECTION 811

#### RESIDENTIAL DISTRICT (R-1)

The purpose of the R-1 District is to permit a degree of development of a rural non-farm nature in areas not expected to have public facilities in the near future. This district also allows the opportunity to satisfy individual housing preferences and shall permit not more than one (1) dwelling unit per 40,000 sq.ft. of lot area unless centralized sewers are available.

#### SECTION 812

#### RESIDENTIAL-AGRICULTURAL DISTRICT (R-2)

The purpose of the R-2 District is to permit the establishment of low density single family and two-family dwellings with lot sizes sufficient for individual water and sewer facilities.

#### SECTION 816

## MANUFACTURED HOME PARK DISTRICT (R-5)

The purpose of the R-5 District is to encourage the development of manufactured home parks in a well-planned environment. Manufactured home parks shall comply with regulations of Chapter 3701-27 of the Ohio Administrative Code as well as those general standards specified in Article 14 of this resolution. Where the standards of the Ohio Administrative Code and Article 14 conflict, the Ohio Administrative Code shall apply.

#### SECTION 818

## Special Recreation District (S-R)

The Special Recreation District consists of areas of the Township where non-profit and for-profit recreational activities are allowed as the primary land use along with ancillary and support type land uses such as storage for the primary recreation activity.

#### SECTION 820

#### COMMERCIAL DISTRICTS

Commercial districts are established to meet the purposes set forth in Sections 821-822, inclusive.

#### SECTION 821

#### COMMERCIAL BUSINESS DISTRICT (C-1)

The purpose of the C-1 District is to encourage the establishment of areas for general commercial uses to meet the needs of a regional market area. Activities in this district may be large space users and the customers using such facilities generally may not make frequent purchases.

## SECTION 822

#### COMMERCIAL MOTOR SERVICE DISTRICT (C-2)

The purpose of the C-2 District is to encourage the establishment of areas for highway commercial uses . This district is specifically designed to service the motoring public.

#### SECTION 830

## INDUSTRIAL DISTRICTS

Industrial districts are established to meet the purposes set forth in Section 831.

#### SECTION 831

#### INDUSTRIAL DISTRICT (I)

The purpose of the I District is to encourage the development of manufacturing and wholesale industrial establishments which are clean, quiet, and free of hazardous or objectionable elements such as noise, odor, dust, smoke, or glare; operate entirely within enclosed structures and generated little industrial

## traffic.

#### SECTION 840

#### PLANNED UNIT DEVELOPMENT

Planned Unit Development is a land development project which is planned as an entity, grouping dwelling units into clusters, allowing an appreciable amount of land for open space, mixing housing types and land uses, and preserving useful natural features. The PUD process discards the traditional use districting, self-executing development regulation for the more open process permitting the application of sound planning principles to the development of various size parcels ranging from small, cluster developments to entire new communities. A simple planned unit development may contain a number of dwellings of the same type combined with common open space. A complex PUD may include a variety of housing types - detached single-family houses; townhouses; and garden, mid-rise, and high-rise apartments - along with open space and common areas containing recreational and community facilities, such as a swimming pool, a school, or a community center. Some PUD's may have a neighborhood/commercial use integrated with the residential development plan.

#### SECTION 850

#### SCHEDULE OF USES

The purpose of the Schedule of Uses is to list different land uses and specify what districts within the community allow those uses. Any uses not listed in the Schedule of Uses are prohibited.

## KEY TO SHEFFIELD TOWNSHIP

## SCHEDULE OF PERMITTED USES

Residential District	-	R-1
Residential-Agricultural District	-	R-2
Manufactured Home Park District	-	R-5
Special Recreation	-	S-R
Commercial Business District	-	C-1 .
Commercial Motor Service District	-	C-2
Industrial District	-	I
Planned Unit Development	-	PUD

Ex.

R-1, R-5 (C-2(c)) = permitted in Residential District (R-1) and Manufactured Home Park District (R-5) and <u>conditionally permitted</u> in Commercial Motor Service District (C-2).

\*

N.

金

# SCHEDULE OF USES

Abrasive manufactureI
Accessory uses and structures incidental to any permitted residential use, such as garages, greenhouses or tool shedAll Districts
Accessory or conjunctive uses incidental to a permitted use and which will not create a nuisance or hazardAll Districts
Acetylene gas manufacture and/or storage(C-1, C-2, I,(c))
Acid manufacture(I(c))
Agencies or offices rendering specialized services in the professions, real estate and brokerage, including service agencies not involving on-premises retail trade not wholesale trade on-premises, nor maintenance of stock of goods for sale to the general publicC-1, C-2
Airports and landing fields for fixed wing aircraft
Alcohol and alcoholic beverages manufacture(I(c))
Alcoholic beverage packaged retail salesC-1, C-2
AmphitheatreS-R
Amusement enterprises such as billiards, pool, bowling, skating rinks, dance hall and similar activities when housed in a permanent structure
but not including theaterC-1
Animal hospitalR-2, C-1
Annealing, annodizingI
Antiques and gift retail salesC-1
Appliance distributors for wholesaleC-1
ArcheryS-R
Art supply retail salesC-1
Asphaltic concrete plantI
Asphaltic manufacture or refiningI
Assembly halls, gymnasiums and similar structures when part of a school or place of worshipAll Districts

Assembly of machines and appliances from previously prepared parts
Automobile, automatic car washC-2
Automobile commercial parking enterprisesC-1, C-2
Automobile (new and used) and accessory salesC-1, C-2
Automobile leasing and truck leasingC-1, C-2
Automobile parking operated in conjunction with permitted uses and in accordance with the requirements of Article 11All Districts
Automobile repair shopC-2
Automobile service stationC-2
Automobile and truck assemblyI
Bakery shops and confectionaries operating both wholesale and retail business provided such operations are limited to 1500 square feet of manufacturing area and to the use of non-smoke producing types of furnacesC-1
BanksC-1
Barber, beauty, and other personal services
Barber, beauty equipment sales and supplyC-1, (R-1, R-2(c))
Basketball courts
Bedding, carpet and pillow manufacturing, cleaning & renovating
Bicycle sale and repairC-1
Billboards (see signs)All Districts
Blueprinting and photostating establishmentsC-1
BookbinderyC-1
Book and stationery storesC-1
Bottling works for soft drinksI
Brick, tile, or terra cotta manufactureI
Bus repair and storagae terminals
Camera sales, supplies, service

Candy products manufactureC-1, (R-1, R-2(c))
Candy products retailC-1, (R-1, R-2(c))
Canvas and burlap products manufacture, sale and storageI
Catering establishmentsC-1
Cellophane manufactureI
Cemeteries
CeramicsC-1, (R-1, R-2(c))
Charitable institutions
Chemicals, manufacture ofI
Churches and other places of worship, including parsonage or rectory
Clothing manufactureI
Clothing salesC-1
Clubs and other places of entertainmentC-1
Coal or coke yardsC-1, I
Cold storage plants, foodC-1, I
Colleges, universities, business colleges, trade schools, music conservatories, dancing schools, and similar organizations offering training in specific fieldsR-1, R-2, C-1
Concession stands
Construction materials, manufacture, storage and sales
Contractor's plants or storage yardsI
Convalescent and nursing homes
Cosmetics and perfume manufactureI
Custodial and diagnostic centers
Dairy products processing, bottling and distribution, cream manufacture, all on a wholesale basisI
Dairy bars for retail sales on the premises onlyC-1
Day nurseries and kindergartensR-1, R-2, R-5, C-1

•

Department and variety stores
Dental laboratoryC-1
Drive-in food dispensaryC-1
Drive-in theater, on a major or secondary major street onlyC-1
Drug storesC-1
Dry cleaning, pressing, and dyeing plants, and related retail service counterC-1
Dwellings, attached single-family such as apartment buildings, row or town houses in groups of not less than 3 or more than 12 units
Dwelling, multi-family with a minimum of 3 unitsPUD
Dwellings, detached single-familyAll Districts
Dwellings, two familyAll Districts except R-1
Eating and drinking establishmentsC-1
Electrical supplies, retailC-1
Electrical repairC-1
Electronic assembly plantI
Enameling, japanning, lacquering of metals(C-1, C-2(c))
Excelsior and fiber manufacture
Farm machinery assembly, repair and salesR-2, C-1, I
Fat rendering, production of fats and oils from animal or vegetable products by boiling or distillationI
Feed sales and storageC-1, I
Fertilizer wholesale sales and blendingC-1, I
Fertilizer retail salesC-1
Finance and loan companiesC-1
Flammable liquids: Handling and storage in bulk plants
Floor covering, manufacture ofI
Florist: Warehousing for wholesale and related retail tradeC-1, I

(

Florist: RetailC-1
Flour and other grain products, milling and storageC-1, I
Food processing in wholesale quantities except meat, fish, poultry, vinegar and yeastI
Food processing: For sale at retail on-the-premises, but excluding the killing and dressing of any flesh or fowlC-1
Food stores (retail only) - grocery, delicatessen, meat and fish but excluding the killing and dressing of any flesh or fowlC-1
Footwear manufacturing and storageI
Footwear, retailC-1
Forging plantsI
FoundariesI
Fraternity houses
Frozen food lockersC-1, I
Funeral homes, undertaking establishments, embalmingAll Residential Districts
Furniture retail sales and floor coverings retail salesC-1
Furriers, retail salesC-1
Fur storageC-1
GalvanizingI
Garbage and waste incinerators(I(c))
Gas, manufacture of(I(c))
Gas storage in quantities provided such facilities are not located within 100 feet of any lot lineI
Gases or liquified petroleum gases in approved portable metal cylinders for storage or saleR-5, C-1, C-2, S-R, I
Gift shop, cardsC-1
Glass manufactureI
Glue and size manufacture(I(c))
Golf courses, but not including commercially operated driving ranges,

pitch & putt, miniature or par 3 coursesS-R
Golf courses, commercially operated driving ranges, pitch & putt, miniature or par 3 coursesS-R
Government buildings: Buildings used exclusively by the Federal, State, County or Village Government for public purposeAll Districts
Government Buildings: Buildings used exclusively by the Federal, State, County or Village Government for public purposes except for garages, repair or storage yard, warehouse and buildings used or intended to be used as correctional or penal institutionsAll Districts
Grounds and facilities for recreational and community center buildings, country clubs, lakes, and other similar facilities operated on a
non-profit basisS-R
Hardware, appliances, and electrical items, retail saleC-1
Hat cleaning and blockingC-1
HeliportR-2, I
Home occupation (See Article 12)R-1, R-2
Horseshoe pitsS-R
Hosiery manufacture
Hospitals and sanitariums located on a major street or secondary major street
Hotels and innsC-1, S-R
Ice manufacture, storage and salesI
Incidental accessory retail uses such as cafeterias, gift or variety shops, soda bars conducted solely for the convenience of the employees, patients, patrons, or visitors on the premises wholly within the principal building and without exterior advertising display
Industrial chemical manufacture except highly corrosive materials
industry not otherwise listed provided the industry is similar to other industries permitted in an industrial district. Such industry shall comply with the design control of a similar industry
Insulation material manufacture and sale
Iron and steel manufacture

)(

Jewelry and watch sale and repairC-1
Junk yards, auto wrecking, salvage yards or scrap yardsR-2, C-1
Kennels, boarding or trainingC-1, I
Laundries: All hand laundries and any small power laundries operated in conjunction with a retail service counter on the premises where not more than 2,000 square feet of floor space is devoted to the laundering and finishing process, provided the total operating capacity of all commercial washing machines shall not exceed 400 pounds and no coal-burning or smoke-producing equipment is usedC-1, I
Laundries, steamC-1
Launderette service: Where individual, family-sized laundry equipment is rented for use by the customerC-1
Laundry pick-up stationsC-1
Leather goods, manufacture (tanning prohibited)I
LibrariesAll Districts
Lock and gunsmithC-1
Lodges, fraternal and social organizationsC-1, S-R
Lumber yards, building materials storage and saleC-1, I
Machine shopsI
Machine tool manufactureI
Machinery manufactureI
Metal fabrication plants using plate and structural shapesI
Metal stamping plantsI
Miniature golfC-1, S-R
Mixing plants for concrete, or paving materials and manufacture of concrete products
Manufactured Kome ParkR-5
Motorcycle sales and repairC-1
MotelsC-1
Motor vehicles and motor vehicle equipment manufactureI

A Contraction

Museums and art galleriesR-1, R-2, Ĉ-1
Music storesC-1
Musical instrument store, sale of and instructionC-1
Newstands as an accessory useC-1
Nursing homesC-1
Office buildings: Governmental and private office buildings, including professional offices
Office equipment and supplies sales and servicesC-1
Office and secretarial service establishmentsÉ-1
Optical and scientific instrument, jewelry and clock, musical instrument manufactureC-1, I
Optical supplies salesC-1
Open hearth and blast furnacesI
Orphanages and/or rehabilitation centersC-1
Oxygen storageI
Paint, retail salesC-1
Paper, cardboard, and building board manufactureI
PavilionS-R, I
Pulp manufactureI
Parks
Pawn shops or second-hand storesC-1
Pet shops, bird stores, taxidermistsC-1
Pharmaceutical products manufactureI
Photographic studios and camera supply storesC-1
Physical culture establishmentsC-1
Picnic areaS-R
Planing or saw mills (other than temporary)C-13-1

.

Plastics manufactureI
Plating worksI
Playgrounds (principal use)C-1, S-R
Playground: Tot-lotC-1, S-R
Plumbing shop and yardC-1, I
Postal facilities private or publicly ownedC-1
Pottery, porcelain and vitreous china manufactureI
Poultry dressing for wholesale, and related retail activitiesC-1
Prefabricating buildings and structural membersI
Printing, publishing and reproduction establishmentsC-1, I
Radio and television studiosC-1
Rag, bag, and carpet cleaning establishmentsC-1
Refuse and waste equipment storageI
Refuse and waste, solid, industrial, such as slag, flue dust, refactories, disposal ofI
Repair and servicing of office and household equipmentC-1
Repair and servicing of industrial equipment, machinery, except railroad equipmentI
Retail stores not otherwise listed, including those conducting incidental light manufacturing or processing of goods above the first floor or in the basement to be sold exclusively on the premises and employing not
more than ten (10) operativesC-1
Retail stores similar to those otherwise named on this listC-1
Riding stablesC-1, S-R
Rock and slag reclamation and crushing & processingI
Rodenticide, insecticide and pesticide mixing plants(1(c))
Rodenticide, insecticide and pesticide sales, storage & service
Shoe repairC-1
Shuffleboard courtsS-R

Sign manufacture and paintingC-1, I
Sign painting, exclusive of manufactureC-1, I
Signs, see Article 12All Districts
Softball diamondAll Districts except C-2
Sorority housesAll Districts except C-2
Sporting good salesC-1
Stadiums, commercialS-R
Stonecutting, monument manufacture and salesC-1, I
Storage, under cover, of goods intended for retail sale on the premises but not including combustibles
Storage warehouses and yards
Swimming pools, accessory use (private residence only)All Districts
Swimming pools and bathing areas, public or private as primary usesR-2, R-2, R-5, C-1, S-R
Tailors, dressmakers, millinersC-1, (R-1, R-2(c))
Tractor or trailer sales or leasing areasC-2, I
Trailer camps for recreationC-2
Truck terminals, repair shops, hauling and storage yards
Upholstery, paper hanging, and decorator shopsC-1
Variety storesC-1
VolleyballS-R
Wastepaper and rags, collection and baling
Wholesale and jobbing establishments, including incidental retail outlets for only such merchandise as is handled at wholesaleC-1
Woodworking shops, mill workC-1, I
Zoos

4

## ARTICLE 9

## DISTRICT REGULATIONS

## SECTION 900

## COMPLIANCE WITH REGULATIONS

The regulations for each district set forth by this resolution shall be minimum regulations and shall apply uniformly to each class or kind of structure or land, except as hereinafter provided:

 No building, structure or land shall be used or occupied and no building or structure or part thereof shall be erected, constructed, reconstructed, moved, or structurally altered except in conformity with all of the regulations herein specified for the district in which it is located;

2. No building or other structure shall be erected or altered:

a. to provide for greater height or bulk;

b. to accommodate or house a greater number of families;

c. to occupy a greater percentage of lot area;

 d. to have narrower or smaller rear yards, front yards, side yards, or other open spaces;

than herein required, or in any other manner be contrary to the provisions of this resolution;

3. No yard or lot existing at the time of passage of this resolution shall be reduced in dimension or area below the minimum requirements set forth herein. Yards or lots created after the effective date of this resolution shall meet at least the minimum requirements set forth herein.

#### SECTION 910

#### OFFICIAL SCHEDULE OF DISTRICT REGULATIONS ADOPTED

District regulations shall be as set forth in the Official Schedule of District Regulations hereby adopted and declared to be a part of this resolution and in Article 10 of this resolution, "Supplementary District Regulations". District regulations for the RMH District shall be those specified in Article 14.

## SECTION 920

## IDENTIFICATION OF THE OFFICIAL SCHEDULE OF DISTRICT REGULATIONS The Official Schedule of District Regulations shall be identified by the signature of the Chairman of the Board of Township Trustees.

variation of the second of the effective date of this resolution shall neet at

standard by process said of the prototo state of the second state in the second state in the second state in the

to been ad listic boal to support a shall be used or

53

## OFFICIAL SCHEDULE OF DIST

OTTY THIL ABE, COUNTY, TOWNSHIP) OF\_

ZDHING HSTRICTS Symbols as used on the official conting map)	PRINCIPALLY PERMITTED USES	CONDITIONALLY PERMITTED	SPECIFIC CONDITONAL USE CRITERIA (As specified in	PLANNED UNIT DEVELOPMENTS (Permitted upon approval of a	(Square Feet			MAXIMUM PERCENTAGE OF LOT TO BE OCCUPIED	MI F
	and essential	Conditional Use Permit after	Section 564)	final development plan by	per hou		(feet)	(Principal and accentry building)	(
	services are included)	* approval by the Board of Zoning Appeals)		Legislative Authority) Yes or no	With On Site Sewage Treatment	With Group or Central Sewage Treatment			
1	2	3	4	5	6	7	8	9	
R-1	Res.	· · ·			40,000	10,000	200	20	1,
R-2	Res/Agr.				40,000	10,000	200	20	1,
	Hgn.								
R-5	Mfg. Home P					4,000	120	35	.  -
S-R	Spec. Rec.	al Us			40,000		200		
_()_		tional							
C-1	Comm.	Condi				5,000	50	. 50	1,
C-2	Comm/Mt. Se					5,000	50	50	
		e							
I	Ind.	hedw				20,000	100	60	1,
		e Sche							
		See							
		Š							

HIS IS TO CERTIFY THAT THIS IS THE OFFICIAL CHEDULE OF DISTRICT REGULATIONS REFER-ED TO IN SECTION 910 AND ARTICLE 9 OF RDINANCE (RESOLUTION) NUMBER\_\_\_\_\_\_\_ F THE CITY (VILLAGE, COUNTY, TOWNSHIP) OF \_\_\_\_\_\_OHIO.

City\*\*Clerk

197\_ Mayor" Date ATTEST\_

AMENDED \_\_\_\_\_, 197\_\_\_\_

Mayor\*

City \*\* Clerk

ATTEST

~

## REGULATIONS

Sheffield OHIO

MAXIMUM HEIGHT OF (PRINCIPAL) BUILDING		MINIMUM YARD DIMENSIONS (feet)				ACCESSORY BUILDINGS			MINIMUM (MANDATORY) OFF-STREET	MINIMUM (MANDATORY) OFF-STREET PARKING SPACE	SIGNS PER- MITTED	OTHER PROVISIONS AND REQUIREMENTS	
		Front	ont Side Yards Rear		Maximum Height	Minimum Distance In Feet To		LOADING SPACE			(Supplementary		
Stories	Feet	side 1		ide side		(feet)	Side Rear lot lot lines lines		(One unit for ezch)	in an		regulations, prohibitions notes, etc)	
11	12	13	14	15	16	17	18	19	20	21	22	23	
	35	40	10	20	10	35	10	10					
	35	40	10	20	10	35	10	10	-			-	
	35	10	15	30	15	30	15	15.					
								L					
								· · · · · ·	÷ ·				
	-												
	50	40	10	200	15	50	100	15	11	11	12	1	
	50	40	10	20	13	50	_10	15	cle	cle	Cle	cle	
	30	40	10	20	15	50	100	15	Article	rt.	Anticle	Arti	
	50	40	10	20	13	50	10	15			- 1		
									See	See	See .	See	
_	50	40	15	30	15	50	15	15					
		•											
•													
									· · · · · · · · · · · · · · · · · · ·				

Oberman of the Board of Township Trustees Oberman of the Board of County Commissione

\*\* Village, County, Township

- ▽ Those lots to be created that have both a public water supply and/or a centralized sewer system require 100 ft. frontage and 10,000 sq. ft.
- Side yard set backs are required in the Commercial Districts (C-1 and C-2) only where a Commercial District abuts a Residential District.
- □ Two family dwellings (duplexes) are allowed on lots or groups of lots that have at least 200 feet of continuous frontage on a dedicated street and a lot area of at least 20,000 square feet.

## ARTICLE 10

## SUPPLEMENTARY DISTRICT REGULATIONS

#### SECTION 1000

#### GENERAL

The purpose of supplementary district regulations is to set specific conditions for various uses, classification of uses, or areas where problems are frequently encountered.

#### SECTION 1001

#### CONVERSION OF DWELLINGS TO MORE UNITS

A residence may not be converted to accommodate an increased number of dwelling units unless:

 The yard dimensions still meet the yard dimensions required by the zoning regulations for new structures in that district;

2. The lot area per family equals the lot area requirements for new structures in that district;

3. The floor area per dwelling unit is not reduced to less than that which is required for new construction in that district;

 The conversion is in compliance with all other relevant codes and resolutions.

#### SECTION 1002

#### PRIVATE SWIMMING POOLS

No private swimming pool, exclusive of portable swimming pools with a diameter less than twelve (12) feet or with an area of less than one hundred (100) square feet shall be allowed in any commercial or residential district, except as an accessory use and unless it complies with the following conditions and requirements:

 The pool is intended and is to be used solely for the enjoyment of the occupants of the principal use of the property on which it is located;

2. It may not be located closer than ten (10) feet to any property line;

3. The swimming pool, or the entire property on which it is located, shall be walled or fenced to prevent uncontrolled access by children from the street or

from adjacent properties. Said fence or wall shall not be less than six (6) feet in height and maintained in good condition with a gate and lock.

#### SECTION 1003

## COMMUNITY OR CLUB SWIMMING POOLS

Community and club swimming pools are permitted in any commercial or residential district, but shall comply with the following conditions and requirements:

 The pool is intended solely for the enjoyment of the members and families and guests of members of the association or club under whose ownership or jurisdiction the pool is operated;

2. The pool and accessory structures thereto, including the areas used by the bathers, shall not be closer than fifty (50) feet to any property line;

3. The swimming pool and all of the areas used by the bathers shall be walled or fenced to prevent uncontrolled access by children from the thoroughfare or adjacent properties. Said fence or wall shall not be less than six (6) feet in height and maintained in good condition.

#### SECTION 1004

#### TEMPORARY BUILDINGS

Temporary buildings, construction trailers, equipment, and materials used in conjunction with construction work only may be permitted in any district during the period construction work is in progress, but such temporary facilities shall be removed upon completion of the construction work. Storage of such facilities or equipment beyond the completion date of the project shall require a zoning permit authorized by the Zoning Inspector.

#### SECTION 1005

#### JUNK YARDS

Automotive graveyards ( 2 cars unlicensed) or places for the collection of scrap metal, paper, rags, glass or junk for salvage or storage purposes or dismantling used cars provided the area used for any or all the above purposes has a solid painted or solid evergreen fence of at least 5 feet in height between said area and any public highway upon which it borders, which fence shall have a set-back of not less than 150 feet from the side road line. The area between said road line and fence shall be graded and seeded. On all sides of the area used for the purposes above mentioned, which do not border upon a highway, there shall be a 10 foot clear area maintained between the used portion and the line of an adjoining owner. Ohio Code 4513.65 for junk cars.

### PARKING AND STORAGE OF CERTAIN VEHICLES

Automotive vehicles or trailers of any kind or type without current license plates shall not be parked or stored on any residentially zoned property other than in completely enclosed buildings. However, one boat and one travel trailer may be stored in the rear yard if they have a current license.

# SECTION 1007

### REQUIRED TRASH AREAS

All commercial, industrial, and multi-family residential uses that provide trash and/or garbage collection areas shall be enclosed on at least three sides by a solid wall or fence of at least four (4) feet in height if such area is not within an enclosed building or structure. Provisions for adequate vehicular access to and from such area or areas for collection of trash and/or garbage as determined by the Zoning Inspector shall be required.

# SECTION 1010

# SUPPLEMENTAL YARD AND HEIGHT REGULATIONS

In addition to all yard regulations specified in the Official Schedule of District Regulations and in other sections of this resolution, the provisions of Sections 1011-1017, inclusive shall be used for interpretation and clarification.

# SECTION 1011

### SETBACK REQUIREMENTS FOR CORNER BUILDINGS

On a corner lot the principal building and its accessory structures shall be required to have the same setback distance from all street right-of-way lines as required for the front yard in the district in which such structures are located.

### SECTION 1012

### VISIBILITY AT INTERSECTONS

On a corner lot in any district, nothing shall be erected, placed, planted, or allowed to grow in such a manner as to materially impede vision between a height of two and a half (2 1/2) and ten (10) feet above the center line grades of the intersecting streets in the area bounded by the right-of-way lines of such corner lots and a line joining points along said street lines fifty (50) feet from the point of intersection.

### SECTION 1013

FENCE AND WALL RESTRICTIONS IN FRONT YARDS In any required front yard, no fence or wall shall be permitted which materially impedes vision across such yard above the height of two and a half (2 1/2) feet, and no hedge or other vegetation shall be permitted which materially impedes vision across such yard between the height of two and a half (2 1/2) and ten (10) feet.

# SECTION 1014

# YARD REQUIREMENTS FOR MULTI-FAMILY DWELLINGS

Multi-family dwellings shall be considered as one (1) building for the purpose of determining front, side, and rear yard requirements. The entire group as a unit shall require one (1) front, one (1) rear, and two (2) side yards as specified for dwellings in the appropriate district. Each individual building shall meet all yard requirements for the appropriate district as though it were on an individual lot.

# SECTION 1015

# SIDE AND REAR YARD REQUIREMENTS FOR NONRESIDENTIAL USES ABUTTING RESIDENTIAL DISTRICTS

Nonresidential buildings or uses shall not be located nor conducted closer than forty (40) feet to any lot line of a residential district, except that the minimum yard requirements may be reduced to fifty (50) percent of the requirement if acceptable landscaping or screening approved by the Zoning Inspector is provided. Such screening shall be a masonry or solid fence between four (4) and eight (8) feet in height maintained in good condition and free of all advertising or other signs. Landscaping provided in lieu of such wall or fence shall consist of a strip of land not less than twenty (20) feet in width planted with an evergreen hedge or dense planting of evergreen shrubs not less than four (4) feet in height at the time of planting. Either type of screening shall not obscure traffic visibility within fifty (50) feet of an intersectioner

### SECTION 1016

# ARCHITECTURAL PROJECTIONS

Open structures such as porches, canopies, balconies, platforms, carports, covered patios, and similar architectural projections shall be considered parts of the building to which attached and shall not project into the required minimum front, side, or rear yard.

# SECTION 1017

#### EXCEPTIONS TO HEIGHT REGULATIONS

The height limitations contained in the Official Schedule of District Regulations do not apply to spires, belfries, cupolas, water tanks, ventilators, chimneys, or other appurtenances usually required to be placed above the roof level and not intended for human occupancy except where the height of such structures will constitute a hazard to the safe landing and

# take-off of aircraft at an established airport.

# SECTION 1020

# SPECIAL PROVISIONS FOR COMMERCIAL AND INDUSTRIAL USES

No land or building in any district shall be used or occupied in any manner creating dangerous, injurious, noxious, or otherwise objectionable conditions which could adversely affect the surrounding areas or adjoining premises, except that any use permitted by this resolution may be undertaken and maintained if acceptable measures and safeguards to reduce dangerous and objectionable conditions to acceptable limits as established by the performance requirements in Sections 1021-1031, inclusive.

# SECTION 1021

### FIRE HAZARDS

Any activity involving the use or storage of flammable or explosive materials shall be protected by adequate fire-fighting and fire-prevention equipment and by such safety devices as are normally used in the handling of any such material. Such hazards shall be kept removed from adjacent activities to a distance which is compatible with the potential danger involved.

# SECTION 1022

### RADIOACTIVITY OR ELECTRICAL DISTURBANCE

No activity shall emit dangerous radioactivity at any point, or electrical disturbance adversely affecting the operation of any equipment at any point other than that of the creator of such disturbance.

# SECTION 1023

#### NOISE

Objectionable noise as determined by the Zoning Inspector which is due to volume, frequency, or beat shall be muffled or otherwise controlled. Air-raid sirens and related apparatus used solely for public purposes are exempt from this requirement.

# SECTION 1024

### VIBRATION

No vibration shall be permitted which is discernible without instruments on any adjoining lot or property.

### SECTION 1025

# AIR POLLUTION

Air pollution shall be subject to the requirements and regulations established by the Director of the Ohio Environmental Protection Agency.

# SECTION 1026

# GLARE

No direct or reflected glare shall be permitted which is visible from any property outside an industrial district or from any street.

na service services and the service of the service Service of the service Service of the service

and the second of the second second

and the second second second

### EROSION

No erosion, by either wind or water, shall be permitted which will carry objectionable substances onto neighboring properties.

# SECTION 1028

# WATER POLLUTION

Water pollution shall be subject to the requirements and regulations established by the Director of the Ohio Environmental Protection Agency.

### SECTION 1030

#### ENFORCEMENT PROVISIONS

The Zoning Inspector, prior to the issuance of a zoning permit, may require the submission of statements and plans indicating the manner in which dangerous and objectionable elements involved in processing and in equipment operations are to be eliminated or reduced to acceptable limits and tolerances.

# SECTION 1031

# MEASUREMENT PROCEDURES

Methods and procedures for the determination of the existance of any dangerous and objectionable elements shall conform to applicable standard measurement procedures published by the American Standards Association, Inc., New York, the Manufacturing Chemists' Association, Inc., Washington, D.C., the United States Bureau of Mines, and the Ohio Environmental Protection Agency.

# ARTICLE 11

# OFF-STREET PARKING AND LOADING FACILITIES

# SECTION 1100

# GENERAL REQUIREMENTS

1. No building or structure shall be erected, substantially altered, or its use changed unless permanently maintained off-street parking and loading spaces have been provided in accordance with the provisions of this resolution.

2. The provisions of this Article, except where there is a change of use, shall not apply to any existing building or structure. Where the new use involves no additions or enlargements, there shall be provided as many of such spaces as may be required by this resolution;

3. Whenever a building or structure constructed after the effective date of this resolution is changed or enlarged in floor area, number of employees, number of dwelling units, seating capacity, or otherwise to create a need for an increase in the number of existing parking spaces, additional parking spaces shall be provided on the basis of the enlargement or change. Whenever a building or structure existing prior to the effective date of this resolution is enlarged to the extent of fifty (50) percent or more in floor area, number of employees, number of housing units, seating capacity or otherwise, said building or structure shall then and thereafter comply with the full parking requirements set forth herein.

#### SECTION 1110

# PARKING SPACE DIMENSIONS

A parking space shall have minimum rectangular dimensions of not less than nine (9) feet in width and nineteen (19) feet in length for ninety (90) degree parking, nine (9) feet in width and twenty-three (23) feet in length for parallel parking, ten (10) feet in width and nineteen (19) feet in length for sixty (60) degree parking, an twelve (12) feet in width and nineteen (19) feet in length for forty-five (45) degree parking. All dimensions shall be exclusive of driveways, aisles, and other circulation areas. The number of required off-street parking spaces is established in Section 1130 of this resolution.

### SECTION 1111

### LOADING SPACE REQUIREMENTS AND DIMENSIONS

A loading space shall have minimum dimensions of not less than twelve (12) feet

in width, fifty (50) feet in length, exlusive of driveways, aisles, and other circulation areas, and a height of clearance of not less than fifteen (15) feet. One off-street loading space shall be provided and maintained on the same lot for every separate occupancy requiring delivery of goods and having a modified gross floor area of up to five thousand (5,000) square feet. One loading space shall be provided for each additional ten thousand (10,000) square feet or fraction thereof.

# SECTION 1112

### PAVING

The required number of parking and loading spaces as set forth in Section 1111 and 1130, together with driveways, aisles, and other circulation areas, shall be improved with such material to provide a durable and dust-free surface.

# SECTION 1113

#### DRAINAGE

All parking and loading areas shall provide for proper drainage of surface water to prevent the drainage of such water unto adjacent properties or walkways.

#### SECTION 1114

#### MAINTENANCE

The owner of property used for parking and/or loading shall maintain such area in good condition without holes and free of all dust, trash, and other debris.

# SECTION 1115

# LIGHTING

Any parking area which is intended to be used during non-daylight hours shall be properly illuminated to avoid accidents. Any lights used to illuminate a parking lot shall be so arranged as to reflect the light away from the adjoining property.

# SECTION 1116

#### LOCATION OF PARKING SPACES

The following regulations shall govern the location of off-street parking spaces and areas:

1. Parking spaces for all detached residential uses shall be located on the same lot as the use which they are intended to serve;

2. Parking spaces for commercial, industrial, or institutional uses shall be

located not more than seven hundred (700) feet from the principal use;

3. Parking spaces for apartments, dormitories, or similar residential uses shall be located not more than three hundred (300) feet from the principal use.

### SECTION 1117

### SCREENING AND/OR LANDSCAPING

Whenever a parking area is located in or adjacent to a residential district it shall be effectively screened on all sides which adjoin or face any property used for residential purposes, by an acceptably designed wall, fence, or planting screen. Such fence, wall, or planting screen shall be not less than four (4) feet nor more than six (6) feet in height and shall be maintained in good condition. The space between such fence, wall, or planting screen, and the lot line of the adjoining premises in any residential district shall be landscaped with grass, hardy shrubs or evergreen ground cover, and maintained in good condition. In the event that terrain or other natural features are such that the erection of such fence, wall, or planting screen will not serve the intended purpose, then no such fence, wall, or planting screen and landscaping shall be required.

#### SECTION 1118

### DISABLED VEHICLES

The parking of a disabled vehicle within any district for a period of more than two (2) weeks shall be prohibited, unless such vehicle is stored in an enclosed garage or other accessory building. Parking of a disabled vehicle within a C-2 District in conjunction with an auto repair or service business shall be allowed for four weeks in an unenclosed parking lot.

# SECTION 1119

# MINIMUM DISTANCE AND SETBACKS

No part of any parking area for more than ten (10) vehicles shall be closer than twenty (20) feet to any dwelling unit, school, hospital, or other institution for human care located on an adjoining lot, unless separated by an acceptably designed screen. If on the same lot with a one-family residence, the parking area shall not be located within the front yard required for such building. In no case shall any part of a parking area be closer than four (4) feet to any established street or alley right-of-way.

# SECTION 1120

#### JOINT USE

Two or more non-residential uses may jointly provide and use parking spaces when their hours of operation do not normally overlap, provided that a written agreement approved by the Zoning Inspector shall be filed with the application

1.5

for a zoning permit.

### SECTION 1121

# WHEEL BLOCKS

Whenever a parking lot extends to a property line, wheel blocks or other suitable devices shall be installed to prevent any part of a parked vehicle from extending beyond the property line.

# SECTION 1122

#### WIDTH OF DRIVEWAY AISLE

Driveways serving individual parking spaces shall be not less than twenty-five (25) feet wide for ninety (90) degree parking, twelve (12) feet wide for parallel parking, seventeen and one-half (17 1/2) feet for sixty (60) degree parking, and thirteen (13) feet for forty-five (45) degree parking.

# SECTION 1123

# ACCESS

Any parking area shall be designed in such a manner that any vehicle leaving or entering the parking area from or into a public or private street shall be traveling in a forward motion. Access driveways for parking areas or loading spaces shall be located in such a way that any vehicle entering or leaving such area shall be clearly visible for a reasonable distance to any pedestrian or motorist approaching the access or driveway from a public or private street.

# SECTION 1124

#### WIDTH OF ACCESS DRIVEWAY

The entrances and exits to the parking area shall be clearly marked. Interior vehicular circulation by way of access roads shall maintain the following minimum standards: For one way traffic the minimum width of fourteen (14) feet except for forty-five (45) degree parking in which case the minimum width of the access road shall be seventeen (17) feet. Access roads for two way traffic shall have a minimum width of twenty-four (24) feet. Parking areas having more than one aisle or driveway shall have directional signs or markings in each aisle or driveway.

#### SECTION 1125

#### STRIPING

All parking areas with a capacity over twelve (12) vehicles shall be striped with double lines (six (6) inches both sides of center) between stalls to facilitate the movement into and out of the parking stalls.

# PARKING SPACE REQUIREMENTS

For the purpose of this resolution the following parking space requirements shall apply:

### SECTION 1131

#### RESIDENTIAL

1. Single family or two family dwelling requires two for each unit.

2. Apartments, or multi-family dwellings require two for each unit.

3. Boarding houses, rooming houses, dormitories, and fraternity houses which have sleeping rooms require one for each sleeping room or one for each permanent occupant.

4. Mobile homes require two for each unit.

# SECTION 1132

#### COMMERCIAL

1. Automobile service garages which also provide repair require one for each two gasoline pumps and two for each service bay.

 Hotels and motels require one per each sleeping room plus one space for each two employees.

 Funeral parlors, mortuaries and similar type uses require one for each 100 square feet of floor area in slumber rooms, parlors, or service rooms.

#### SECTION 1133

#### RECREATIONAL OR ENTERTAINMENT

 Dining rooms, restaurants, taverns, night clubs, etc. require one for each 200 square feet of floor area.

2. Bowling alleys require four for each alley or lane plus one additional space for each 100 square feet of the area used for restaurant, cocktail lounge, or similar use.

3. Dance floors and skating rinks require one for each 100 square feet of floor area used for the activity.

4. Outdoor swimming pools, public or community or club, require one for each 5 persons capacity plus one for each 4 seats or one for each 30 square feet floor area used for seating purposes whichever is greater.

5. Auditoriums, sport arenas, theaters, and similar uses require one for each 4 seats.

6. Retail stores require one for each 250 square feet of floor area.

 Banks, financial institutions and similar uses require one for each 200 square feet of floor area.

8. Offices, public or professional administration, or service buildings require one for each 400 square feet of floor area.

9. All other types of business or commercial uses permitted in any business or commercial district require one for each 300 square feet of floor area.

# SECTION 1134

#### INSTITUTIONAL

 Churches and other places of religious assembly require one for each 5 seats.

2. Hospitals require one for each bed.

 Sanitariums, homes for the aged, nursing homes, children homes, asylums, and similar uses require one for each 2 beds.

4. Medical and dental clinics require one for every 200 square feet floor area of examination, treating room, office, and waiting room.

5. Libraries, museums, and art galleries require one for each 400 square feet floor area.

### SECTION 1135

# SCHOOLS (PUBLIC, PAROCHIAL, OR PRIVATE)

1. Elementary and junior high schools require two for each classroom and one for every eight seats in auditoriums or assembly halls.

2. High schools require one for every ten students and one for each teacher and employee.

3. Business, technical, and trade schools require one for each two students.

4. Colleges and universities require one for each four students.

5. Kindergartens, child care centers, nursery schools, and similar uses require two for each classroom but not less than six for the building.

### INDUSTRIAL

1. All types of industrial, storage, and wholesale uses permitted in any industrial district require one for every 2 employees (on the largest shift for which the building is designed) plus one for each motor vehicle used in the business.

2. Cartage, express, parcel delivery, and freight terminals require one for every 2 employees (on the largest shift for which the building is designed) and one for each motor vehicle maintained on the premises.

# SECTION 1140

# GENERAL INTERPRETATIONS

In the interpretation of this Article, the following rules shall govern:

1. Parking spaces for other permitted or conditional uses not listed in this Article shall be determined by the Board upon an appeal from a decision of the Zoning Inspector.

2. Fractional numbers shall be increased to the next whole number.

\*\*\*

3. Where there is an adequate public transit system or where for any other reason parking demand is unusually low, then the parking space provisions cited above may be reduced proportionately by the Board upon an appeal from a decision of the Zoning Inspector.

ow stupy aloois doll the

# ARTICLE 12

# SIGNS

# SECTION 1200

#### INTENT

The purpose of this Article is to promote and protect the public health, welfare, and safety by regulating existing and proposed outdoor advertising, outdoor advertising signs, and outdoor signs of all types. It is intended to protect property values, create a more attractive economic and business climate, enhance and protect the physical appearance of the community, and preserve the scenic and natural beauty of designated areas. It is further intended to reduce sign or advertising distraction and obstructions that may contribute to traffic accidents, reduce hazards that may be caused by signs overhanging or projecting over public rights-of-way, provide more open space, curb the deterioration of the natural environment, and enhance community development.

# SECTION 1201

# GOVERNMENTAL SIGNS EXCLUDED

For the purpose of this resolution "sign" does not include signs erected and maintained pursuant to and in discharge of any governmental function, or required by any law, ordinance, or governmental regulation.

### SECTION 1202

#### GENERAL REQUIREMENTS FOR ALL SIGNS AND DISTRICTS

The regulations contained in this section shall apply to all signs and all use districts.

1. Any illuminated sign or lighting device shall employ only light emitting a light of constant intensity, and no sign shall be illuminated by or contain flashing, intermittent, rotating, or moving light or lights. In no event shall an illuminated sign or lighting device be placed or directed so as to permit the beams and illumination therefrom to be directed or beamed upon a public thoroughfare, highway, sidewalk, or adjacent premises so as to cause glare or reflection that may constitute a traffic hazard or nuisance;

2. No sign shall employ any parts or elements which revolve, rotate, whirl, spin or otherwise make use of motion to attract attention. Subsections 1 and 2 of this section shall not apply to any sign performing a public service function indicating time, temperature, stock market quotations or similar services; 3. All wiring, fittings, and materials used in the construction, connection, and operation of electrically illuminated signs shall be in accordance with the provisions of the local electric code in effect, if any;

4. No projecting sign shall be erected or maintained from the front or face of a building a distance of more than two (2) feet, including those projecting from the face of any theater, hotel, or motel marquee;

5. No sign shall be placed on the roof of any building, except those signs whose supporting structure is screened so the sign appears to be a continuation of the face of the building;

6. No portable or temporary sign shall be placed on the front or face of a building or on any premises, except as provided in Section 1220 herein;

7. No sign or part thereof shall contain or consist of banners, posters, pennants, ribbons, streamers, spinners, or other similar moving devices. Such devices, as well as strings of lights, shall not be used for the purpose of advertising or attracting attention when not part of a sign;

8. No sign erected or maintained in the window of a building, visible from any public or private street or highway, shall occupy more than twenty (20) percent of the window surface;

9. No sign of any classification shall be installed, erected, or attached in any form, shape, or manner to a fire escape or any door or window giving access to any fire escape;

10. All signs hung and erected shall be plainly marked with the name of the person, firm, or corporation responsible for maintaining the sign;

11. Should any sign be or become unsafe or be in danger of falling, the owner thereof or the person maintaining the same, shall upon receipt of written notice from the Zoning Inspector proceed at once to put such sign in a safe and secure condition or remove the sign;

12. No sign shall be placed in any public right-of-way except publicly-owned signs, such as traffic control signs and directional signs. Signs directing and guiding traffic and parking on private property but bearing no advertising matter shall be permitted on any property.

# SECTION 1203

### MEASUREMENT OF SIGN AREA

The surface area of a sign shall be computed as including the entire area within a regular, geometric form or combinations of regular, geometric forms comprising all of the display area of the sign and including all of the elements of the matter displayed. Frames and structural members not being advertising matter shall not be included in computation of surface area.

# SIGNS PERMITTED IN ALL DISTRICTS NOT REQUIRING A PERMIT

1. Signs advertising the sale, lease, or rental of the premises upon which the sign is located, shall not exceed twelve (12) square feet in area, except in all residential districts where the area of the sign shall not be more six (6) square feet;

2. Professional name plates not to exceed four (4) square feet in area;

3. Signs denoting the name and address of the occupants of the premises, not to exceed two (2) square feet in area.

# SECTION 1211

# SIGNS PERMITTED IN ANY DISTRTCT REQUIRING A PERMIT

1. Signs or bulletin boards customarily incidental to places of worship, libraries, museums, social clubs, or societies, which signs or bulletin boards shall not exceed fifteen (15) square feet in area and which shall be located on the premises of such institution;

2. Any sign advertising a commercial enterprise, including real estate developers or subdividers, in a district zoned residential shall not exceed twelve (12) square feet in area and shall advertise only the names of the owners, trade names, products sold and/or the business or activity conducted on the premises where such sign is located.

# SECTION 1212

SIGNS PERMITTED IN COMMERCIAL AND INDUSTRIAL DISTRICTS REQUIRING A PERMIT The regulations set forth in this section shall apply to signs in all commercial and industrial districts and such signs shall require a permit.

1. In a commercial or industrial district, each business shall be permitted one flat or wall on-premises sign. Projection of wall signs shall not exceed two feet measured from the face of the main building. The area of all permanent on-premises signs for any single business enterprise may have an area equivalent to one and one half (1 1/2) square feet of sign area for each lineal foot of building width, or part of a building, occupied by such enterprise but shall not exceed a maximum area of one hundred (100) square feet.

2. In a commercial or industrial district, two off-premises signs with a total area not exceeding six hundred (600) square feet may be permitted at a single location. No single off-premises sign shall exceed one thousand two hundred (1200) square feet, nor shall off-premises signs visible to approaching traffic have a minimum spacing of less than two hundred (200) feet. Off-premises signs shall conform to all applicable yard and height regulations for the appropriate zoning district, except that such signs intended to be viewed from an elevated highway shall not be more than twenty (20) feet above the level of the roadway

at its nearest point. Off-premises wall signs shall have all structural and supporting members concealed from view.

### SECTION 1220

#### TEMPORARY SIGNS

Temporary signs not exceeding fifty (50) square feet in area, announcing special public or institutional events, the erection of a building, the architect, the builders, or contractors may be erected for a period of sixty (60) days plus the construction period. Such temporary signs shall conform to the general requirements listed in Section 1202, the setback requirements in Sections 1240-1243 and, in addition, such other standards deemed necessary to accomplish the intent of this Article as stated in Section 1200.

# SECTION 1221

#### FREE STANDING SIGNS

Free-standing on-premises signs not over thirty (30) feet in height, having a maximum total sign area of one hundred (100) square feet per display area and located not closer than ten (10) feet to any street right-of-way line and not closer than thirty (30) feet to any adjoining lot line may be erected to serve a group of business establishments. There shall be only one free-standing sign for each building, regardless of the number of businesses conducted in said building.

# SECTION 1222

# WALL SIGNS PERTAINING TO NON-CONFORMING USES

On-premises wall signs pertaining to a non-conforming use shall be permitted on the same premises of such use, provided the area of such sign does not exceed twelve (12) square feet.

### SECTION 1230

# POLITICAL SIGNS

No political sign shall be posted in any place or in any manner that is destructive to public property upon posting or removal. No political sign shall be posted in a public right-of-way nor shall any such sign be posted on a utility pole. No political sign shall be posted more than sixty (60) days before an election. All candidates for public office, their campaign committees, or other persons responsible for the posting on public property of campaign material shall remove such material within two weeks following election day.

#### SECTION 1240

### SIGN SETBACK REQUIREMENTS

89

Except as modified in Sections 1241-1244, on-premises signs where permitted shall be set back from the established right-of-way line of any thoroughfare at least ten (10) feet. No off-premises sign shall be erected in front of the required setback line for the appropriate zoning district.

# SECTION 1241

#### INCREASED SETBACK

For every square foot by which any on-premises sign exceeds fifty (50) square feet, the setback shall be increased by one-half (1/2) foot but need not exceed one hundred (100) feet.

#### SECTION 1242

# SETBACKS FOR OFF-PREMISES SIGNS

If a setback line is not established for the appropriate zoning district, off-premises signs shall be set back a minimum of twenty (20) feet from the right-of-way line.

# SECTION 1243

# SETBACKS FOR PUBLIC AND QUASIPUBLIC SIGNS

Real estate signs and bulletin boards for a church, school or any other public, religious or educational institution may be erected not less than ten (10) feet from the established right-of-way line of any street or highway provided such sign or bulletin board does not obstruct traffic visibility at street or highway intersections.

# SECTION 1244

# SPECIAL YARD PROVISIONS

On-premises signs where permitted shall be erected or placed in conformity with the side and rear yard requirements of the district in which located, except that in any residential district, on-premises signs shall not be erected or placed within twelve (12) feet of a side or rear lot line. If the requirements for a single side yard in the appropriate zoning district is more than twelve (12) feet, the latter shall apply.

# SECTION 1250

#### LIMITATION

For the purpose of this resolution, outdoor advertising off-premises signs shall be classified as a business use and be permitted in al districts zoned for industrial or business or lands used for agricultural purposes. In addition, regulation of signs along interstate and primary highways shall conform to the requirements of Ohio Revised Code Chapter 5516 and the

# regulations adopted pursuant thereto.

### SECTION 1260

#### VIOLATIONS

In case any sign shall be installed, erected, constructed, or maintained in violation of any of the terms of this resolution, the Zoning Inspector shall notify in writing the owner or lessee thereof to alter such sign so as to comply with this resolution. Failure to comply with any of the provisions of this Article shall be deemed a violation and shall be punishable under Section 340 of this resolution. Political signs posted in violation of Section 1230 of this resolution are subject to removal by the Zoning Inspector five (5) days after written notice of violation of Section 1230 has been given.

to deside do youllighter ploted dourdado dan each brack within the

CARTS STATES

devisition reportion of these chains restart of equilibrity purphers. restartion, reportion of these shall restartion with proferry highways a

# ARTICLE 13

#### ę.

# PLANNED UNIT DEVELOPMENT

# SECTION 1300

# OBJECTIVES FOR PLANNED UNIT DEVELOPMENTS

It shall be the policy of the Township of Saybrook to promote progressive development of land and construction thereon by encouraging planned unit developments to achieve:

1. A maximum choice of living environments by allowing a variety of housing and building types and permitting an increased density per acre and a reduction in lot dimensions, yards, building setbacks, and area requirements;

2. A more useful pattern of open space and recreation areas and, if permitted as part of the project, more convenience in the location of accessory commercial uses and services;

3. A development pattern which preserves and utilizes natural topography and geologic features, scenic vistas, trees, and other vegetation, and prevents the disruption of natural drainage patterns;

4. A more efficient use of land than is generally achieved through conventional development resulting in substantial savings through shorter utilities and streets;

5. A development pattern in harmony with land use density, transportation facilities, and community facilities objectives of the comprehensive plan.

The Township is also prepared to accept a greater population density in undeveloped areas than that reflected by present zoning provided the developer can demonstrate that any increment of public cost clearly attributable to increased densities will be compensated for by the private amenities and public benefits to be achieved by the plan of development.

### SECTION 1301

#### PROVISIONS GOVERNING PLANNED UNIT DEVELOPMENTS

Because of the special characteristics of planned unit developments, special provisions governing the development of land for this purpose are required.Whenever there is a conflict or difference between the provisions of this article and those of the other articles of this resolution, the provisions of this article shall prevail. Subjects not covered by this article shall be governed by the respective provisions found elsewhere in this resolution.

### APPLICATION AND PROCEDURE

Upon approval by the Zoning Commission and the Board of Township Trustees, a planned unit development district may be applied to any existing residential district. Upon approval of a final development plan, the Official Zoning Map shall be annotated for the land area involved so that the district name includes the notation, "PUD". Planned Unit Development districts shall be approved by the Zoning Commission and the Board of Township Trustees in the manner provided in Sections 1350-1364 of this Article.

### SECTION 1310

#### USES PERMITTED

Compatible residential, commercial, industrial, public, and quasi-public uses may be combined in PUD districts provided that the proposed location of the commercial or industrial uses will not adversely affect adjacent property, and/or the public health, safety, and general welfare. Lot area and other yard requirements of the residential districts established in Article 8 shall apply except as modified in Sections 1325 and 1327.

The amount of land devoted to commercial and/or industrial use in a residential-commercial-industrial or residential-commercial development shall be determined by the Zoning Commission and approved by the Board of Township Trustees.

# SECTION 1320

#### MINIMUM PROJECT AREA

The gross area of a tract of land to be developed in a planned unit development district shall be a minimum of twenty (20) acres, provided, however, that smaller parcels may be considered on the basis of their potential to satisfy the objectives of this Article as stated in Section 1300.

When the planned unit development proposes a mixture of residential uses with commercial and/or industrial uses, the Zoning Commission may limit the development of not more than eight (8) percent of the tract to commercial uses and not more than twelve (12) percent of the tract to industrial uses.

# SECTION 1321

# PROJECT OWNERSHIP

The project land may be owned, leased, or controlled either by a single person or corporation, or by a group of individuals or corporations. Such ownership may be by a public or private corporation.

SECTION 1322

#### COMMON OPEN SPACE

A minimum of twenty (20) percent of the land developed in any planned unit development project shall be reserved for common open space and recreational facilities for the residents or users of the area being developed. The open space shall be disposed of as required in Section 1323 of this resolution.

# SECTION 1323

# DISPOSITION OF OPEN SPACE

The required amount of common open space land reserved under a planned unit development shall either be held in corporate ownership by owners of the project area for the use of each owner who buys property within the development or be dedicated to the Township and retained as common open space for parks, recreation, and related uses. All land dedicated to the Township must meet the Zoning Commission's requirements as to size, shape, and location. Public utility and similar easements and right-of-ways for water courses and other similar channels are not acceptable for common open space dedication to the Township unless such land or right-of-way is usable as a trail or other similar purpose and approved by the Zoning Commission.

The responsibility for the maintenance of all open spaces shall be specified by the developer before approval of the final development plan.

# SECTION 1324

#### UTILITY REQUIREMENTS

Underground utilities, including telephone and electrical systems, are required within the limits of all planned unit developments. Appurtenances to these systems which can be effectively screened may be excepted from this requirement if the Zoning Commission finds that such exemption will not violate the intent or character of the proposed planned unit development.

### SECTION 1325

#### MINIMUM LOT SIZES

1. Lot area per dwelling unit may be reduced by not more than forty (40) percent of the minimum lot area required in the Official Schedule of District Regulations. A planned unit development need not conform to the density requirements of Article 8. A diversification of lot sizes is encouraged.

2. Lot widths may be varied to allow for a variety of structural designs. It is also recommended that setbacks be varied.

### SECTION 1326

#### LOTS TO ABUT UPON COMMON OPEN SPACE

Every property developed under the planned unit development approach should be

designed to abut upon common open space or similar areas. A clustering of dwellings is encouraged. In areas where town houses are used, there shall be no more than eight (8) town house units in any contiguous group.

### SECTION 1327

#### HEIGHT REQUIREMENTS

For each foot of building height over the maximum height regulations specified in Article 9, the distance between such buildings and the side and rear property lines of the planned unit development project areas shall be increased by a one (1) foot addition to the side and rear yard required in the districts.

# SECTION 1328

### PARKING

Off-street parking, loading, and service areas shall be provided in accordance with Article 11 of this resolution. However, off-street parking and loading areas shall not be permitted within fifteen (15) feet of any residential use.

### SECTION 1329

# PERIMETER YARDS

Notwithstanding the provisions of this Article, every lot abutting the perimeter of the planned unit development district shall maintain all yard requirements specified in Article 9 for the applicable conventional zoning district.

### SECTION 1340

# ARRANGEMENT OF COMMERCIAL USES

When planned unit development districts include commercial uses, commercial buildings and establishments shall be planned as groups having common parking areas and common ingress and egress points in order to reduce the number of potential accident locations at intersections with thoroughfares. Planning screens or fences shall be provided on the perimeter of the commercial areas abutting residential areas.

The plan of the project shall provide for the integrated and harmonious design of buildings, and for adequate and properly arranged facilities for internal traffic circulation, landscaping, and such other features and facilities as may be necessary to make the project attractive and efficient from the standpoint of the adjoining and surrounding non-commercial areas.

All areas designed for future expansion or not intended for immediate improvement or development shall be landscaped or otherwise maintained in a neat and orderly manner as specified by the Zoning Commission.

# ARRANGEMENT OF INDUSTRIAL USES

Planned Unit Development Districts may include industrial uses if it can be shown that the development results in a more efficient and desirable use of land.

Industrial uses and parcels shall be developed in parklike surroundings utilizing landscaping and existing woodlands as buffers to screen lighting, parking areas, loading areas or docks, and/or outdoor storage of raw materials or products. A planned industrial area shall provide for the harmony of buildings and a compact grouping in order to economize in the provision of such utility services as are required. Thoroughfares shall be kept to a minimum throughout a planned industrial area in order to reduce through traffic.

Project side yards of forty (40) feet and a rear yard of fifty (50) feet shall be required if the project is located adjacent to any residential uses. All intervening spaces between the right-of-way line and project building line and intervening spaces between buildings, drives, parking areas, and improved areas shall be landscaped with trees and plantings and properly maintained at all times.

# SECTION 1350

# PROCEDURE FOR APPROVAL OF PUD DISTRICT Planned Unit Development Districts shall be approved in accordance with the procedures in Sections 1351-1364.

### SECTION 1351

# PRE-APPLICATION MEETING

The developer shall meet with the Zoning Inspector and Commission prior to the submission of the preliminary development plan. The purpose of this meeting is to discuss early and informally the purpose and effect of this resolution and the criteria and standards contained herein, and to familiarize the developer with the comprehensive development plan, and major thoroughfare plan, the parks and public open space plan, the subdivision regulations, and the drainage, sewer, and water systems of the Township.

# SECTION 1352

# CONTENTS OF APPLICATION FOR APPROVAL OF PRELIMINARY DEVELOPMENT PLAN

An application for preliminary planned unit development shall be filed with the Chairman of the Zoning Commission by at least one owner or lessee of property for which the planned unit development is proposed. At a minimum, the application shall contain the following information filed in triplicate:

Name, address, and phone number of applicant;

2. Name, address, and phone number of registered surveyor, registered engineer and/or urban planner assisting in the preparation of the preliminary development plan;

Legal description of property;

4. Description of existing use;

5. Zoning district(s);

28

6. A vicinity map at a scale approved by the Zoning Commission, showing property lines, streets, existing and proposed zoning, and such other items as the Zoning Commission may require to show the relationship of the planned unit development to the comprehensive plan and to existing schools and other community facilities and services;

7. A preliminary development plan at a scale approved by the Commission showing topography at two (2) foot intervals; location and type of residential, commercial, and industrial land uses; layout, dimensions, and names of existing and proposed streets, right-of-ways, utility easements, parks and community spaces; layout and dimensions of lots and building setback lines; preliminary improvement drawings showing water, sewer, drainage, electricity, telephone, and natural gas; and such other characteristics as the Zoning Commission deems necessary;

8. Proposed schedule for the development of the site;

9. Evidence that the applicant has sufficient control over the land in question to initiate the proposed development plan within five (5) years.

The application for preliminary planned unit development shall be accompanied by a written statement by the developer setting forth the reasons why, in his opinion, the planned unit development would be in the public interest and would be consistent with the Township's's statement of objectives for planned unit developments in Section 1300 of this resolution.

### SECTION 1353

<u>PUBLIC HEARING BY ZONING COMMISSION</u> Within thirty (30) days after receipt of the preliminary development plan, the Zoning Commission shall hold a public hearing.

# SECTION 1354

NOTICE OF PUBLIC HEARING BY ZONING COMMISSION IN NEWSPAPER Before holding the public hearing provided in Section 1353, notice of such hearing shall be given in one (1) or more newspapers of general circulation of the Township at least twenty (20) days before the date of said hearing. The notice shall set forth the time and place of the public hearing and a general description of the planned unit development.

# SECTION 1355

# NOTICE TO PROPERTY OWNERS BY ZONING COMMISSION

Before holding the public hearing required in Section 1353, written notice of such hearing shall be sent by the Chairman of the Zoning Commission by first class mail, at least twenty (20) days before the hearing, to all owners of property contiguous to or directly across the street from the area proposed to be included within the planned unit development district. The failure to deliver the notice, as provided in this section, shall not invalidate any such aproval. The notice shall contain the same information as required of notices published in newspapers as specified in Section 1354.

#### SECTION 1356

# APPROVAL IN PRINCIPLE BY ZONING COMMISSION

Within thirty (30) days after the public hearing required by Section 1353, the Zoning Commission shall review the preliminary development plan to determine if it is consistent with the intent and purpose of this resolution; whether the proposed development advances the general welfare of the community and neighborhood; and whether the benefits, combination of various land uses, and the interrelationship with the land uses in the surrounding area justify the deviation from standard district regulations. The Commission's approval in principle of the preliminary development plan shall be necessary before an applicant may submit a final development plan. Approval in principle shall not be construed to endorse a precise location of uses, configuration of parcels, or engineering feasibility. The Zoning Commission may seek assistance in making its recommendation from the County Planning Commission or any other appropriate source.

# Section 1357

# FINAL DEVELOPMENT PLAN

After approval in principle of the preliminary development plan, the developer shall submit a final development plan to the Zoning Commission. The final development plan shall be in general conformance with the preliminary development plan approved in principle.

### SECTION 1358

# CONTENTS OF APPLICATION FOR APPROVAL OF FINAL DEVELOPMENT PLAN

An application for approval of the final development plan shall be filed with the Chairman of he Zoning Commission by at least one (1) owner or lessee of property for which the planned unit development is proposed. Each application shall be signed by the owner or lessee, attesting to the truth and exactness of all information supplied on the application for final development plan. Each application shall clearly state that the approval shall expire and may be revoked if construction on the project has not begun within five (5) years from the date of issuance of the approval. At a minimum, the application shall contain the following information:

1. A survey of the proposed development site, showing the dimensions and bearings of the property lines, area in acres, topography, existing features of the development site, including major wooded areas, structures, streets, easements, utility lines, and land uses;

2. All the information required on the preliminary development plan; the location and sizes of lots, location and proposed density of dwelling units, non-residential building intensity; and land use considered suitable for adjacent properties;

3. A schedule for the development of units to be constructed in progression and a description of the design principles for buildings and streetscapes; tabulation of the number of acres in the proposed project for various uses, the number of housing units proposed by type; estimated residential population by type of housing; estimated non-residential population; anticipated timing for each unit; and standards for height, open space, building density, parking areas, population density and public improvements proposed for each unit of the development whenever the applicant proposes an exception from standard zoning districts or other resolutions governing development;

4. Engineering feasibility studies and plans showing, as necessary, water, sewer, drainage, electricity, telephone, and natural gas installations; waste disposal facilities; street improvements, and nature and extent of earth work required for site preparation and development;

5. Site plan, showing building(s), various functional use areas, circulation, and their relationship;

6. Preliminary building plans, including floor plans and exterior elevations;

7. Landscaping plans;

8. Deed Restrictions, protective covenants, and other legal statements or devices to be used to control the use, development and maintenance of the land, and the improvements thereon, including those areas which are to be commonly owned and maintained.

# SECTION 1359

#### PUBLIC HEARING BY ZONING COMMISSION

Within thirty (30) days after submission of the final development plan, the Zoning Commission may hold a public hearing. If a second public hearing is held, notice shall be given as specified in Sections 1354 and 1355.

### RECOMMENDATION BY ZONING COMMISSION

Within sixty (60) days after receipt of the final development plan, the Zoning Commission shall recommend to the Board of Township Trustees that the final development plan be approved as presented, approved with supplementary conditions, or disapproved. The Zoning Commission shall then transmit all papers constituting the record and the recommendations to the Board of Township Trustees.

# SECTION 1361

1.785

### CRITERIA FOR RECOMMENDATIONS BY ZONING COMMISSION

Before making its recommendation as required in Section 1360, the Zoning Commission shall find that the facts submitted with the application and presented at the public hearing establish that:

 The proposed development can be initiated within five (5) years of the date of approval;

2. Each individual unit of the development, as well as the total development, can exist as an independent unit capable of creating an environment of sustained desirability and stability or that adequate assurance will be provided that such objective will be attained; the uses proposed will not be detrimental to present and potential surrounding uses, but will have a beneficial effect which could not be achieved under standard district regulations;

3. The streets and thoroughfares proposed are suitable and adequate to carry anticipated traffic, and increased densities will not generate traffic in such amounts as to overload the street network outside the planned unit development;

4. Any proposed commercial development can be justified at the locations proposed;

5. Any exception from standard district requirements is warranted by the design and other amenities incorporated in the final development plan, in accord with the planned unit development and the adopted policy of the Zoning Commission and the Board of Township Trustees;

5. The area surrounding said development can be plained and zoned in coordination and substantial compatibility with the proposed development;

7. The planned unit development is in general conformance with the comprehensive plan of the County;

8. The existing and proposed utility services are adequate for the population densities and non-residential uses proposed.

The Zoning Commission may seek assistance in making its recommendation from the

County Planning Commission or any other appropriate source.

# SECTION 1362

### ACTION BY BOARD OF TOWNSHIP TRUSTEES

Within sixty (60) days after receipt of the final recommendation of the Zoning Commission, the Board of Township Trustees shall by resolution either approve, approve with supplementary conditions, or disapprove the application as presented. If the application is either approved or approved with conditions, the Board of Township Trustees shall direct the Zoning Inspector to issue zoning permits only in accordance with the approved final development plan and the supplementary conditions attached thereto.

# SECTION 1363

# SUPPLEMEN'TARY CONDITIONS AND SAFEGUARDS

In approving any planned unit development district, the Board of Township Trustees may prescribe appropriate conditions and safeguards in conformity with this resolution. Violation of such conditions or safeguards, when made a part of the terms under which the final development plan is approved, shall be deemed a violation of this resolution and punishable under Section 340 of this resolution.

# SECTION 1364

# EXPIRATION AND EXTENSION OF APPROVAL PERIOD

The approval of a final development plan for a planned unit development district shall be for a period not to exceed five (5) years to allow for preparation and recording of the required subdivision plat and the development of the project. If no construction has begun within five (5) years after approval is gran ted, the approved final development plan shall be void and the land shall revert to the district regulations in which it is located. An extension of the time limit or modification of the approved final development plan may be approved if the Zoning Commission finds that such extension or modification is not n conflict with the public interest.

No zoning amendment passed during the time period granted for the approved final development. plan shall in any way affect the terms under which approval of the planned unit development was granted.

# ARTICLE 14

# MANUFACTURED HOME PARK DISTRICTS

# SECTION 1400

#### INTENT

It is the intent of this article to regulate the location of, and to encourage, stabilize, and protect the development of well-planned manufactured\_home parks.

# SECTION 1410

# APPROVAL PROCEDURES

Manufactured home parks shall be located only in the Manufactured Home Park District (R-5) and shall be developed according to the general standards and regulations stated and referenced in Article.14. The procedure to amend the Official Zoning Map to establish the R-5 District shall be that procedure for amendments specified in Article 6.

# SECTION 1420

# GENERAL STANDARDS FOR MANUFACTURED HOME PARKS

The Zoning Commission and the Board of Township Trustees shall review the particular facts and circumstances of each proposed manufactured home park in terms of the following standards and shall find adequate evidence showing that the manufactured home park development:

1. Will be designed, constructed, operated, and maintained so as to be harmonious and appropriate in appearance with the existing or intended character of the general vicinity and that such use will not change the essential character of the same area;

2. Will not be hazardous or detrimental to existing or future neighboring uses;

3. Will be served adequately by essential public facilities and services such as highways, streets, police and fire protection, drainage, refuse disposal, and schools; or that the persons or agencies responsible for the establishment of the proposed park shall be able to provide adequately any such services;

Will be consistent with the intent and purpose of this resolution and the comprehensive plan;

5. Will have vehicular approaches to the property which shall be so designed as not to create an interference with traffic on surrounding public streets or

# roads;

6. Will not result in the destruction, loss, or damage of natural, scenic, or historic features of major importance.

7. Minimum parcel size to establish a manufactured home park must be five (5) acres.

# SECTION 1430

# MANUFACTURED HOME PARK REQUIREMENTS

Manufactured home parks shall meet the requirements of Chapter 3701-27 of the Ohio Administrative Code adopted by the Public Health Council under the authority of Ohio Revised Code Section 3733.02.

# SECTION 1440

# MINIMUM FLOOR AREA

Individual manufactured homes located within the R-5 district shall have a minimum floor area of seven hundred (700) square feet. OWR Thousand (1000)